

2019 Coordinated Public Transit–Human Services Transportation Plan





# • 2019 Coordinated Public Transit-Human Services Transportation Plan

# **2019 Coordinated Public Transit-Human Services Transportation Plan**

# Boston Region Metropolitan Planning Organization Update

# **Project Manager**

Betsy Harvey

# **Project Principal**

Alexandra Kleyman

# **Graphics**

Kim DeLauri Ken Dumas

# **Cover Design**

Kim DeLauri

## **Editor**

David Davenport

The preparation of this document was supported by the Federal Highway Administration through MPO 3C PL contract #105757 and the Federal Transit Administration through §5303 contract #106374.

Central Transportation Planning Staff
Directed by the Boston Region Metropolitan
Planning Organization. The MPO is composed of
state and regional agencies and authorities, and
local governments.

August 2019

# **Notice of Nondiscrimination Rights and Protections**

The MPO complies with Title VI of the Civil Rights Act of 1964, the Americans with Disabilities Act (ADA) and other federal and state nondiscrimination statutes and regulations in all programs and activities. The MPO does not discriminate based on race, color, national origin (including limited English proficiency), religion, creed, gender, ancestry, ethnicity, disability, age, sex, sexual orientation, gender identity or expression, veteran's status (including Vietnamera veterans), or background. Any person who believes herself/himself or any specific class of persons to have been subjected to discrimination prohibited by Title VI, ADA, or another nondiscrimination statute or regulation may, herself/himself or via a representative, file a written complaint with the MPO. Complaints filed under federal law (based on race, color, national origin [including limited English proficiency], sex, age, or disability) must be filed no later than 180 calendar days after the date the person believes the discrimination occurred. Complaints filed under Massachusetts General Law (based on race, color, religious creed, national origin, sex, sexual orientation, disability, or ancestry) or Governor's Executive Order 526, section 4 (based on race, color, age, gender, ethnicity, sexual orientation, gender identity or expression, religion, creed, ancestry, national origin, disability, veteran's status [including Vietnam-era veterans], or background) must be filed no later than 300 calendar days after the date the person believes the discrimination occurred. A complaint form and additional information may be obtained at www.bostonmpo.org or by contacting the MPO staff (see below).

## Contact MPO Staff

# By mail:

Boston Region MPO Central Transportation Planning Staff 10 Park Plaza, Suite 2150 Boston, MA 02116

# By telephone:

857.702.3701 (voice), 617.570.9193 (TTY)

# By fax:

617.570.9192

# By email:

eharvey@ctps.org



## **Abstract**

The Coordinated Public Transit—Human Services Transportation Plan (Coordinated Plan) documents the Boston Region Metropolitan Planning Organization (MPO) area's current transportation providers; unmet transportation needs for seniors (people ages 65 years old and older) and people with disabilities; strategies and actions to meet the unmet needs; and priorities for implementation. The primary purpose of the Coordinated Plan is to improve coordination among transit agencies and other transportation providers to better serve the transportation needs of seniors and people with disabilities. The Coordinated Plan accomplishes this by setting regional priorities for transportation investments and initiatives for human services and public transit coordination.

In addition, the Coordinated Plan guides organizations in the region to develop proposals that are eligible to receive funding from the Federal Transit Administration's (FTA) Section 5310 program, Enhanced Mobility of Seniors and Individuals with Disabilities Program. This program provides capital and operations assistance for services that improve mobility for seniors and people with disabilities. In Massachusetts, the Massachusetts Department of Transportation manages the application process for the Section 5310 program, under the Community Transit Grant Program (CTGP). Per FTA guidance, the MPO's Coordinated Plan is updated every four years in concert with the Long-Range Transportation Plan. This 2019 update can be used by CTGP applicants starting in the state fiscal year 2021 application cycle.

# v • 2019 Coordinated Public Transit-Human Services Transportation Plan

# **TABLE OF CONTENTS**

ABSTRACT	IV
EXECUTIVE SUMMARY	ES-1
ES.1 Introduction.	ES-1
ES.2 Existing Public Transit Services	ES-1
ES.3 Demographic Analysis	ES-2
ES.4 Identifying Unmet Transportation Needs, Strategies to Address Them, and Priorities for Implementation	ES-5
ES.4.1 Project and Recipient Section 5310 Program Eligibility Requirements	ES-5
ES.4.2 Identifying Needs: Findings from Public Engagement	ES-5
ES.4.3 Priorities for Implementation	ES-11
ES.5 Conclusion	ES-13
CHAPTER 1—INTRODUCTION	1-1
1.1 Regulatory Background	1-2
1.2 Purpose of the Coordinated Plan	
1.3 Developing the Coordinated Plan	1-2
1.4 Guidance for Section 5310 Program Applicants	1-4
1.5 2019 Coordinated Plan Content	1-4
CHAPTER 2—EXISTING TRANSPORTATION SERVICES	2-1
2.1 MBTA	2-2
2.1.1 Rail Rapid Transit	2-2
2.1.2 Bus Rapid Transit	2-3
2.1.3 Bus and Trackless Trolley	2-3
2.1.4 Commuter Rail	2-3
2.1.5 Commuter Ferry	2-3
2.1.6 Paratransit	2-4
2.2 Regional Transit Authorities	2-4
2.2.1 Cape Ann Transportation Authority (CATA)	2-4
2.2.2 Greater Attleboro Taunton Regional Transit Authority (GATRA)	2-4
2.2.3 MetroWest Regional Transit Authority (MWRTA)	2-4

2.2.4 Montachusett Regional Transit Authority (MART)
2.2.5 Brockton Area Transit (BAT)2-5
2.2.6 Lowell Regional Transit Authority (LRTA)2-5
2.2.7 Merrimack Valley Regional Transit Agency (MVRTA) 2-5
2.3 Massachusetts Port Authority (Massport)
2.4 Transportation Management Associations (TMA)
2.4.1 Alewife TMA
2.4.2 Charles River TMA
2.4.3 CrossTown Connect
2.4.4 Medical Academic and Scientific Community Organization (MASCO) 2-7
2.4.5 MetroWest/495TMA
2.4.6 Middlesex 3 TMA
2.4.7 Neponset Valley TMA
2.4.8 North Shore TMA
2.4.9 Route 128 Business Council
2.4.10 Transportation Solutions for Commuters (TranSComm)
2.5 Private Nonprofit Services
2.5.1 Medical Services for Patients or Employees
2.5.2 University-Contracted Shuttle Services
2.6 Long-Distance Transit Providers    2-10
2.7 Municipal Services
2.8 Volunteer Driver Programs   2-11
CHAPTER 3—DEMOGRAPHIC ANALYSIS
3.1 Today's Demographics
3.2 Demographic Projections
CHAPTER 4—IDENTIFYING UNMET TRANSPORTATION NEEDS, STRATEGIES TO ADDRESS THEM AND PRIORITIES FOR IMPLEMENTATION
4.1 Project and Recipient Section 5310 Program Eligibility Requirements
4.2 Purpose and Approach to Public Engagement

4	I.2.1 In-person Public Engagement Events4-3
4	I.2.2 Online Public Engagement
4.3	Findings from Public Engagement: Respondents
4.4	Findings from Public Engagement: Needs and Strategies
4.5	Priorities for Implementation
CHAI	PTER 5—CONCLUSION5-1
TAI	BLES
ES-1	Summary of Unmet Transportation Needs for Seniors and People with Disabilities and Potential Strategies and Actions to Address the Needs
ES-2	State Funding Resources
3-1	Boston Region MPO Population with Disabilities by Age Cohort
4-1	Summary of Unmet Transportation Needs for Seniors and People with Disabilities and Potential Strategies and Actions to Address these Needs
4-2	State Funding Resources
FIG	BURES
ES-1	Population Projections by Age Cohort, 2010 and 2040
ES-2	Share of Comments by Topic Area
1-1	Municipalities in the Boston Region MPO
3-1	Population Ages 65 and Older, by Municipality
3-2	Share of the Population Ages 65 and Older, by Municipality
3-3	Population with Disabilities, by Municipality
3-4	Share of the Population with Disabilities, by Municipality
3-5	Population Projections by Age Cohort, 2010 and 2040
4-1	Respondent Affiliation for the Survey Conducted in the Second Phase 4-5
4-2	Share of Comments by Topic Area

# **APPENDICES**

APPENDIX A—MBTA AND RTA TRANSIT SERVICES	<b>A</b> -
APPENDIX R—SURVEYS USED TO DEVELOP THE COORDINATED PLAN	B-



# **EXECUTIVE SUMMARY**

## **ES.1 Introduction**

The primary purpose of the Coordinated Public Transit—Human Services Transportation Plan (Coordinated Plan) is to improve coordination among public transit agencies and other transportation providers to better meet the transportation needs of seniors and people with disabilities. The Coordinated Plan accomplishes this by identifying the transportation needs of these populations and setting regional priorities for transportation investments and initiatives for human services and public transit coordination. In addition, the Coordinated Plan guides organizations in the region in the development of their applications for the Federal Transit Administration's (FTA) Section 5310 program, Enhanced Mobility of Seniors and Individuals with Disabilities Program.

Within the Boston region, this plan defines the following:

- Current transportation providers
- Unmet transportation needs for seniors (ages 65 years and older) and people with disabilities
- Strategies and actions to meet the unmet needs
- Priorities for implementation

Per FTA recommendation, the Boston Region Metropolitan Planning Organization's (MPO) Coordinated Plan is updated every four years in conjunction with the Long-Range Transportation Plan (LRTP). This 2019 update to the Boston region's Coordinated Plan replaces the MPO's 2015 Coordinated Plan and should be referred to in Community Transit Grant Program applications beginning with the state fiscal year 2021 application cycle.

# **ES.2 Existing Public Transit Services**

Chapter 2 documents existing transportation services in the Boston region. Numerous public, nonprofit, and private providers operate transit services in the region.

The region's transit providers that serve Boston region MPO towns include the following providers:

- Massachusetts Bay Transportation Authority
- MetroWest Regional Transit Authority (RTA)
- Cape Ann Transit Authority
- Brockton Area Transit Authority

- Greater Attleboro Taunton RTA
- Montachusett RTA
- Lowell RTA
- Merrimack Valley RTA

In addition to the MBTA and RTAs, several Transportation Management Associations (TMA) operate within the region. ATMA is a membership-based coalition of businesses, universities and other institutions, and municipalities that collaborate to provide transportation solutions for commuters. There are 10 TMAs in the Boston region. TMAs provide transportation for employees of the TMA membership and sometimes for the public.

Locally, many municipalities offer transportation services for seniors and/or people with disabilities. Municipal Councils on Aging (COA) provide support services that may include transportation to seniors, families, and caregivers. Some municipalities also offer local transportation for all residents, such as Lexington's Lexpress bus.

Some nonprofit organizations and local private institutions operate transit services in the region for employees, patients, and students between their various campuses and nearby neighborhoods. Smaller services also provide local transportation for seniors or people with disabilities. Private for-profit senior care companies and taxi companies around the region may also provide transportation.

In addition, several long-distance transportation providers operate within the region. For-profit companies offer bus or ferry service for long-distance commuting and tourism. Meanwhile, Amtrak, a quasi-public corporation, provides rail service to the Boston region.

Finally, several volunteer driver programs operate within the Boston region that provide transportation for seniors and people with disabilities. These operate within specified municipalities, are restricted to seniors and people with disabilities, and may only provide certain types of trips.

# **ES.3** Demographic Analysis

Chapter 3 provides demographic data about seniors and people with disabilities in the region as well as demographic projections for the senior population for 2040. Developing an understanding of current and changing demographics about these populations provided important background information for staff to conduct public engagement to identify unmet transportation needs throughout the region.

In the Boston region, 13.4 percent of the population falls into the FTA definition of a senior (individuals ages 65 years or older). As of 2010, Boxborough has the fewest number of seniors, with 421 individuals, while Boston has the most, with 62,237 individuals.

In the Boston region, 459,866 people, or 10.4 percent of the population, reported having a disability on the 2013–17 American Community Survey. Boxborough has the lowest share of people with disabilities in the Boston region, with 5 percent, while Holbrook has the highest share, with 16.7 percent.

Seniors in the Boston region are more likely than the rest of the population to have a disability. About one-third of seniors have a disability, compared to the 7.6 percent of people between the ages of 18 and 64 and the 3.9 percent of people younger than age 18 who have a disability, although there are more people in the 18 to 64 cohort who have a disability.

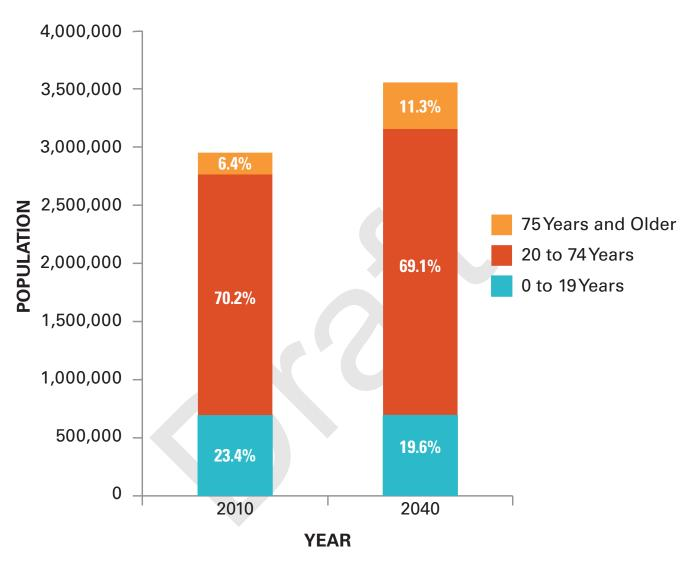
Demographic projections show that the share of the population 75 years of age or older is projected to increase between 2010 and 2040.<sup>2</sup> Figure ES-1 shows the current and projected age cohort breakdowns of the population living in households in 2010 and 2040.<sup>3</sup>

People with disabilities are those who self-identify as having one or more of the following physical and/ or mental disabilities: hearing difficulty, vision difficulty, cognitive difficulty, ambulatory difficulty, self-care difficulty, or independent living difficulty.

<sup>2</sup> The demographic projections developed for the LRTP identify seniors as the population 75 years of age or older.

<sup>3</sup> The population that lives in a household is slightly less than the total population. The total population count includes people who live in group quarters, while the population living in a household does not.

Figure ES-1
Population Projections by Age Cohort, 2010 and 2040



Source: Data from the University of Massachusetts Donahue Institute and the Metropolitan Area Planning Council.

Demographic projections have not been developed for people with disabilities. However, approximately one-third of seniors have a disability. With a projected increase in the share of the population in this age cohort, the share of the population with disabilities may also increase. These data suggest that the MPO and other transportation planning agencies and providers will increasingly need to plan for the transportation needs of seniors and people with disabilities as they make up an increasing share of the region's population.

# ES.4 Identifying Unmet Transportation Needs, Strategies to Address Them, and Priorities for Implementation

Chapter 4 describes the public outreach conducted and key findings that led to the definition of the unmet needs, strategies, and priorities for mobility improvements for seniors and people with disabilities in the Boston region.

# ES.4.1 Project and Recipient Section 5310 Program Eligibility Requirements

FTA divides eligible 5310 program project types into traditional capital projects and nontraditional projects, while eligible recipients are divided into direct recipients and subrecipients.

FTA defines traditional capital projects as those planned, designed, and carried out to meet the special transportation needs of seniors and people with disabilities when public transit is insufficient, inappropriate, or unavailable. Nontraditional projects are defined as those that exceed transportation services required by the Americans with Disabilities Act (ADA), improve access to fixed-route service and decrease reliance by people with disabilities on ADA-complementary paratransit service, or provide alternatives to public transit that assist seniors and people with disabilities with transportation. FTA regulations also specify how the funding should be split between these two project types—at least 55 percent of program funds must be used for traditional projects and the remaining 45 percent may be used for nontraditional projects.

Direct recipients of Section 5310 program funding must be states or local government authorities, while nonprofit organizations and other entities that operate public transit services may be subrecipients.

# ES.4.2 Identifying Needs: Findings from Public Engagement

MPO staff conducted outreach through in-person events and online surveys with municipal officials, transit providers, human services agencies, and members of the public for feedback on unmet transportation needs for seniors and people with disabilities.

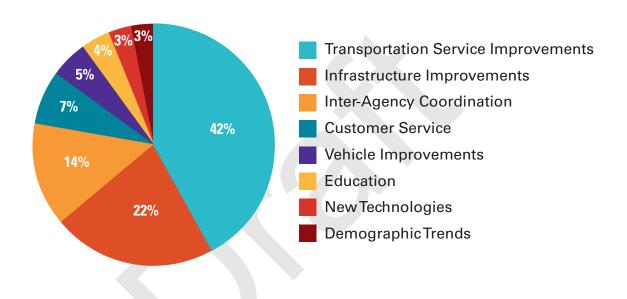
Based on 914 comments received, MPO staff divided input into the following topic areas:

- New Technology
- Customer Service
- Demographic Trend
- Education
- Infrastructure Improvement

- Inter-Agency Coordination
- Transportation Service Improvement
- Vehicle Improvement

Figure ES-2 below shows the breakdown of comments (relating either to needs or strategies and actions) by topic area.

Figure ES-2
Share of Comments by Topic Area



Source: Boston Region MPO.

Table ES-1 summarizes the unmet transportation needs and the potential strategies and actions to meet those needs, as identified through public engagement.

1019 Coordinated Public Transit-Human Services Transportation Plan

Table ES-1
Summary of Unmet Transportation Needs for Seniors and People with Disabilities and Potential Strategies and Actions to Address the Needs

TOPIC AREA	TOPIC AREA DESCRIPTION	UNMET TRANSPORTATION NEEDS	POTENTIAL STRATEGIES AND ACTIONS
New Technologies	Input that relates to technologies that are changing, or that may change, how people access and use transportation (such as cell phone apps, automated vehicles, and TNCs)	<ul> <li>Assistance with navigating transportation apps</li> <li>No access to a smartphone and so inability to access apps with which to use TNCs</li> </ul>	<ul> <li>Pursue public-private collaborations to provide more reliable and affordable services, such as with TNCs</li> <li>Use technology to provide customers better access to real-time information, such as through apps or at transit stops</li> <li>Provide on-demand transportation services that do not require smart phones</li> </ul>
Customer Service	Input that relates to customer service provided by transportation operators, including driver behavior and communication with passengers	<ul> <li>Greater sensitivity from drivers to the needs of seniors and people with disabilities</li> <li>Information about available transportation options</li> <li>Transit service announcements at stations and on-board vehicles in non-English languages</li> <li>Better customer service from TNC operators</li> <li>Signage that is easier to read by people with visual impairments, and audio announcements that are easier to hear</li> </ul>	<ul> <li>Provide training for transit vehicle drivers to help them become better aware of how to help seniors and people with disabilities use public transit</li> <li>Provide a one-stop contact to call to get information about available transit services</li> <li>Develop volunteer services to assist patients going to medical appointments</li> </ul>
Demographic Trends	Input that relates to demographic trends that may affect transportation service in the future	<ul><li>Aging population</li><li>Increasing number of older workers</li></ul>	<ul> <li>A large aging population means there is a need for more public transit options to serve this population's needs</li> <li>People are working longer; transit should accommodate that trend</li> </ul>
Education	Input that relates to educational and training opportunities around using public transit	<ul> <li>Training opportunities to help seniors and people with disabilities learn to use fixed-route transit</li> <li>Assistance using smart phone apps and other web-based tools</li> </ul>	<ul> <li>Provide training for adult drivers who are giving up their cars to help them transition to using public transit</li> <li>Provide travel training for seniors and people with disabilities to teach them which transportation services are available and how to use them, including training on how to use smart phone apps to access these services</li> <li>Raise the profile of available transportation services for seniors and people with disabilities through innovative advertising</li> </ul>

Infrastructure

Improvements

**TOPIC AREA** 

**TOPIC AREA DESCRIPTION** 

Input that relates to maintaining

existing or constructing new

transportation infrastructure

	transportation infrastructure	<ul> <li>Amenities at bus stops and transit stations, such as lighting, benches, or shelters, as well as accessibility infrastructure, such as ramps</li> <li>Gaps in the sidewalk and bicycle route networks, especially to and from transit stops</li> </ul>	<ul> <li>Ensure that sidewalks and street crossings leading to bus stops are safe and fully ADA compliant</li> <li>Remove snow on sidewalks and at bus stops</li> </ul>
		<ul> <li>Maintenance of existing pedestrian infrastructure, including tripping hazards on sidewalks, ADA-accessible ramps, unplowed sidewalks in the winter (especially near bus stops), and faded crosswalks</li> </ul>	
Inter-agency Coordination	Input that relates to coordination between transportation providers	Coordination of transit services between municipalities, as municipal boundaries limit the ability of some to access destinations in other towns, especially outside of Boston	Improve coordination between RTAs and other transit provider schedules to reduce transfer times and improve overall connectivity between service areas
		<ul> <li>Coordination of transit services and scheduling between transit providers, especially between RTAs and for those</li> </ul>	Transit providers could share assets to improve cost efficiencies, such as vans or dispatch systems
		<ul><li>communities at the edge of multiple RTAs</li><li>Shorter transfer times</li></ul>	Develop collaborations between municipalities to organize senior and/or paratransit shuttles that meet a common need
			Develop collaborations between TNCs and COAs
			Transit providers could coordinate with medical facilities to arrange patient appointments that align with available public transit
			Develop regional coordination between COAs to use unused vehicle capacity and increase efficiency
			Develop more efficient transfer points between RTAs
			Improve regional coordination between paratransit providers so that users can transfer easily
			Integrate scheduling among transit and paratransit providers such that riders have easier access to multimodal transportation options, integrated fares, and dynamic scheduling

**UNMET TRANSPORTATION NEEDS** 

• Accessible on-street infrastructure, especially sidewalks and

street crossings

POTENTIAL STRATEGIES AND ACTIONS

• Improve accessibility and comfort at transit stations, with features

such as high-level platforms, elevators, escalators, benches, and

bus stop shelters

TOPIC AREA	TOPIC AREA DESCRIPTION	UNMET TRANSPORTATION NEEDS	POTENTIAL STRATEGIES AND ACTIONS
Transportation Service Improvements	Input that relates to the expansion of public transit services (including new transit routes, frequency, and	<ul> <li>Non-medical transportation, such as to shopping, jobs, and social events</li> <li>Public transit service beyond the Boston urban core</li> </ul>	Provide dedicated transit service that brings seniors and/or people with disabilities to and from non-medical destinations such as job centers and shopping
	operating hours)	<ul> <li>Stops or stations near facilities such as senior centers or housing</li> </ul>	Provide direct transit service between senior centers and medical centers
		<ul> <li>Service within municipalities that lack public transit for seniors or people with disabilities</li> </ul>	Provide longer operating hours for transit to and from COAs and senior centers, especially on weekday evenings and on weekends
		<ul> <li>Connections between major transportation nodes, especially on weekends</li> </ul>	Provide bus service to and from commuter rail and subway stations beyond the morning and evening rush hours
		First- and last-mile connections between transit stations and the passenger's destination or home	Provide transit service for medical trips that can be requested the same day as the medical appointment
		Transit service that connects suburban municipalities (as opposed to service in and out of Boston)	Provide first- and last-mile transit service between major transit stations and final destinations
		Reliable employment transportation for people with disabilities	<ul> <li>Align bus, subway, and commuter rail schedules to reduce transfer times</li> </ul>
		<ul> <li>Longer operating hours for senior transportation in the evening</li> </ul>	<ul> <li>Provide public transit that connects senior centers and housing and train stations</li> </ul>
		On-demand transit for medical trips that need to be taken at short notice	<ul> <li>Add more bus stops at senior housing and senior centers</li> <li>Provide east-west transit service and between municipalities</li> </ul>
		Access to medical facilities in nearby communities. Due to limited transit service across municipal boundaries,	Provide more transit service to both Boston-area hospitals and hospitals in the suburbs
		<ul> <li>accessing medical facilities in other towns is challenging</li> <li>Better reliability of existing transit and paratransit services</li> </ul>	Pursue public-private partnerships to provide on-call transportation (such as with TNCs) to provide for same-day transportation needs
		Better alignment of schedules between transit providers	Provide more frequent bus service in suburban communities
		Greater frequency of fixed-route transit services, including senior transportation, commuter rail, and bus services, particularly during off-peak hours	
	Input that relates to the accessibility of vehicles	More vehicles, such as taxis, trains, buses, paratransit, and TNCs, that are accessible to people using all types of assistive mobility devices	Assign more space on public transit vehicles specifically for seniors and people with disabilities
			Design public transit vehicles so that they are easier to get in and out of for seniors and people with disabilities
			Have more wheelchair-accessible vehicles available in taxi and TNC fleets



2019 Coordinated Public Transit–Human Services Transportation Plan • ES-10

# ES-11 • 2019 Coordinated Public Transit-Human Services Transportation Plan

# ES.4.3 Priorities for Implementation

The priorities listed below could help improve coordination between transportation services for seniors and people with disabilities in a cost-effective manner, while expanding transportation options for seniors and people with disabilities.

- Coordinate public transit services
- Expand operating hours
- Add new transit routes where they are currently lacking
- Improve accessibility of infrastructure

Given the size of the Boston region and number and size of different agencies that offer grants and technical assistance, it would be unwieldly to prioritize strategies and actions based on available resources. Rather, Table ES-2 provides a list of some of the state and federal funding that is available from Massachusetts Department of Transportation, the MPO, and the Metropolitan Planning Area Council (MAPC) (the region's regional planning agencies) that could conceivably support the implementation of the strategies and actions listed in Chapter 4, in addition to the Section 5310 program.

# 2019 Coordinated Public Transit-Human Services Transportation Plan ● ES-12

# Table ES-2 State Funding Resources

AGENCY	FUNDING SOURCE	DESCRIPTION	TYPE OF RESOURCE
MassDOT	Community Transit Grant Program	Provides funding for capital and operating expenses and mobility management to improve mobility for seniors and people with disabilities. Includes FTA Section 5310 program funding.	Project implementation
Boston Region MPO	Transportation Improvement Program	Provides funding for transportation infrastructure projects. A portion of total available funding is reserved each year for the Community Connections investment program, which will begin accepting applications for the pilot year of funding in fall 2019. Eligible projects include:  • Initial startup operating costs for first-mile and last-mile connections (which may be in the form of transit, bicycle, or pedestrian connections)  • Parking management  • Wayfinding  • Education	Project implementation
Boston Region MPO and MAPC	Community Transportation Technical Assistance Program	Provides municipal officials with technical advice on local transportation concerns, including safety, bicycle and pedestrian access, parking, and roadway redesign	Technical assistance

AGENCY	FUNDING SOURCE	DESCRIPTION	TYPE OF RESOURCE
Boston Region MPO	Regional Transit Service Planning Technical Support	Provides RTAs, TMAs, and municipalities with assistance to address transit issues related to route planning, ridership, costeffectiveness, and other service characteristics	Technical assistance
MAPC	Corridor/Subarea Planning Studies	Provides technical assistance to address local parking management and corridor-wide multimodal planning and transit service operations	Technical assistance
MAPC	Alternative-Mode Planning and Coordination	Provides planning support to advance the use of non-SOV modes, including assistance to areas that are underserved by RTAs and where there are gaps in the transit network	Technical assistance

FTA = Federal Transit Administration. MAPC = Metropolitan Area Planning Council. MassDOT = Massachusetts Department of Transportation. MPO = Metropolitan Planning Organization. TMA = Transportation management association. RTA = Regional transit authority. SOV = Single-occupancy vehicle.

Sources: Boston Region MPO, MassDOT, and MAPC.

## ES.5 Conclusion

The Coordinated Plan was produced with input from transit providers, human service and other organizations that serve seniors and people with disabilities, municipalities, and members of the public. The Plan documents the existing transportation services in the Boston region; describes the regions current demographic patterns and forecasts; and identifies the region's unmet transportation needs, strategies to meet those needs, and priorities for implementation.

Overall, most comments from public engagement relate to improving transportation services, followed by improving transportation infrastructure. While there are many transportation options in the Boston region, a lack of coordination between agencies continues to be a barrier with regards to improved access to desired destinations. The report includes some potential strategies to address these needs and possible implementation priorities. The Boston region's Coordinated Plan is expected to be updated again in four years in concert with the MPO's next planned LRTP update, per federal recommendation.







# **CHAPTER 1—INTRODUCTION**

The Boston Region Metropolitan Planning Organization's (MPO) Coordinated Public Transit—Human Services Transportation Plan (Coordinated Plan) is developed to improve transportation services for seniors and people with disabilities in the Boston region. The primary purpose of the Coordinated Plan is to improve coordination among transit agencies and other transportation providers to better serve the transportation needs of seniors and people with disabilities. It does so by facilitating the coordination of transportation resources and setting regional priorities for transportation investments and initiatives for human services and public transit coordination. It also supports applications to the Federal Transit Administration's (FTA) Enhanced Mobility of Seniors and Individuals with Disabilities Program (Section 5310 program). This chapter describes the regulatory background of the Coordinated Plan. It also describes in more detail the purpose of the plan, the process of developing the plan, guidance to applicants for using this plan to develop their applications, and the plan's content.

# 1.1 Regulatory Background

Signed into law in 2005, the Safe, Accountable, Flexible, Efficient Transportation Equity Act: A Legacy for Users (SAFETEA-LU) was the first federal surface transportation funding legislation to establish the requirement for a locally developed Coordinated Plan to support several FTA formula grant programs. SAFETEA-LU required projects proposed in applications for funding from FTA human-service transportation programs to be included in a Coordinated Plan. These programs included: (1) Enhanced Mobility for Seniors and Individuals with Disabilities; (2) Job Access and Reverse Commute (JARC, Section 5316 program); and (3) New Freedom (Section 5317 program).

Since this initial legislation, the programs for which the Coordinated Plan is required in order for grant applicants to receive funding have changed. Moving Ahead for Progress in the 21st Century, also known as MAP-21, signed into law on July 6, 2012, eliminated JARC and merged the activities in the New Freedom Program with the Section 5310 program. On June 6, 2015, FTA issued its most recent guidance on the administration of the Section 5310 program: Circular (C) 9070.1G, *Enhanced Mobility of Seniors and Individuals with Disabilities Program Guidance and Application Instructions*. This guidance continues to be in force under the current federal surface transportation legislation, Fixing America's Surface Transportation Act, also known as the FAST Act. Among other things, C 9070.1G states that to be eligible for funding, projects must be included in a locally developed Coordinated Plan.

# 1.2 Purpose of the Coordinated Plan

In general, Coordinated Plans are intended to improve the coordination and reduce duplication of transportation services for seniors and people with disabilities. They document unmet transportation needs and service gaps for seniors and people with disabilities; current transportation services in the region; potential strategies and actions for improving mobility for seniors and people with disabilities; and priorities for their implementation. Projects proposed for Section 5310 program funding must be included in a locally developed Coordinated Plan.

# 1.3 Developing the Coordinated Plan

In Massachusetts, the Department of Transportation (MassDOT) manages the application process for the Section 5310 program under a consolidated competitive grant program called the Community Transit Grant Program (CTGP). Massachusetts regional planning agencies (RPA) are responsible for developing the Coordinated Plan for their region. As the MPO for the Boston area RPA, the Boston Region MPO develops the Coordinated Plan for the 97 municipalities within its region. Figure 1-1, below, shows the municipalities within the MPO region.<sup>4</sup>

<sup>4</sup> Since the Boston Region MPO's last Coordinated Plan update in 2015, four municipalities have left the Boston Region MPO—Duxbury, Hanover, Pembroke, and Stoughton. They are now part of the Old Colony Planning Commission (OCPC). Applicants in those municipalities should refer to OCPC's Coordinated Plan.

1-3 • 2019 Coordinated Public Transit-Human Services Transportation Plan

Figure 1-1
Municipalities in the Boston Region MPO



Source: Boston Region MPO.

In keeping with FTA guidance, this Coordinated Plan was developed through a process that included input from seniors, people with disabilities, representatives of transportation providers, and other members of the public and was updated in conjunction with the MPO's most recent Long-Range Transportation Plan (LRTP), Destination 2040. Public input gathered during the development of the LRTP was also used to inform this update of the Coordinated Plan.

# 1.4 Guidance for Section 5310 Program Applicants

As described above, to be considered for Section 5310 program funding, projects must be included in the Coordinated Plan. FTA maintains flexibility with regards to what it means for a project to be included in a Coordinated Plan. Given the large and diverse nature of the Boston region, the transportation needs and strategies described in this Coordinated Plan are broad in order to elicit a range of project proposals that are tailored by applicants to meet the local conditions of their service area and the interests of their ridership. All Section 5310 program applications must address a need or strategy identified in Chapter 4. This 2019 update to the Boston region's Coordinated Plan replaces the MPO's 2015 Coordinated Plan and should be referred to in CTGP applications beginning with the state fiscal year 2021 application cycle.

#### 1.5 **2019 Coordinated Plan Content**

In keeping with FTA guidance, this Coordinated Plan includes the following components:

- 1. An assessment of available services that identifies current transportation providers (public, private, and nonprofit)
- 2. An assessment of transportation needs for people with disabilities and seniors
- 3. Strategies, activities, and projects to address the identified gaps between current services and needs, as well as opportunities to achieve efficiencies in service delivery
- 4. Priorities for implementation based on available resources, time, and feasibility

Chapter 2 lists the public transit services available in the Boston region. Chapter 3 describes the demographics of the Boston region. Chapter 4 identifies the unmet transportation needs of seniors and people with disabilities as identified through public engagement, potential strategies and actions to meet those needs, and possible priorities for implementation. Finally, Chapter 5 provides a conclusion.



# **CHAPTER 2—EXISTING TRANSPORTATION SERVICES**

This chapter describes the transportation services that operate in the Boston region, including those provided by the Massachusetts Bay Transportation Authority (MBTA), Regional Transit Authorities (RTA), Transportation Management Associations (TMA), and municipal and nonprofit providers. A map of the MBTA, RTA, and TMA transit systems is provided in Appendix A. An understanding of existing transit services provided important background information for identifying unmet transportation needs when conducting public engagement throughout the region.

## **2.1 MBTA**

The MBTA is the primary transit provider in the Boston region. It directly operates or hires contractors to operate heavy rail, rapid transit, light rail, bus rapid transit, local and express bus, trackless trolley, commuter ferry, and paratransit services. The MBTA's fixed-route system is a predominantly hub-and-spoke network that serves 175 municipalities. The commuter rail network extends beyond the MPO's boundary, while bus service extends from Boston to just beyond Interstate 95 and rapid transit, light rail, and bus rapid transit services are mostly limited to municipalities east of Interstate 95. Commuter boat services link two locations in Boston and link to two municipalities on the South Shore

# 2.1.1 Rail Rapid Transit

The MBTA rail rapid transit system serves 140 stations on four lines: the Red Line (including the Mattapan Trolley), the Orange Line, the Blue Line, and the Green Line.

Red Line—The Red Line has 22 stations on its two branches: the Ashmont
Branch between Alewife Station, in North Cambridge, and Ashmont Station in
Dorchester, and the Braintree Branch between Alewife Station and Braintree
Station in Braintree. All stations are accessible, except Wollaston Station, which
is currently undergoing renovation and will be accessible when this is complete.
The Red Line directly serves the municipalities of Cambridge, Somerville,
Boston, Quincy, and Braintree.

The Mattapan Trolley is an extension of the Red Line, and connects Ashmont Station with seven stations through Dorchester and a portion of the town of Milton, with the terminus in the Mattapan neighborhood of Boston. Seven of the line's eight stations are accessible.

- Orange Line—The Orange Line operates between Oak Grove Station, in Malden, and the Forest Hills Station in the Forest Hills neighborhood of Boston. All of its 20 stations are accessible. It directly serves the municipalities of Boston, Malden, Medford, Somerville, and Boston.
- **Blue Line**—The Blue Line operates between Wonderland Station in Revere and Bowdoin Station in downtown Boston. It serves 12 stations, 11 of which are accessible. It directly serves the municipalities of Revere and Boston.
- Green Line—The Green Line is a light rail line that consists of four branches, the B, C, D, and E. Combined, there are 66 stops and stations on the Green Line. Thirty-two of them are accessible. The Green Line serves Cambridge, Boston, Brookline, and Newton.

Several projects are underway or planned to improve accessibility on the Green Line. The consolidation of four B Line stations—St. Paul Station with Boston University West Station and Babcock Station with Pleasant Street Station—will include accessible level boarding. In 2018, the MBTA broke ground on the Green Line Extension (GLX), which will go from Lechmere in Cambridge to College Avenue in Medford and Union Square in Somerville. The GLX will feature seven new stations and provide service to Cambridge, Somerville, and Medford. The extension is expected to be completed in 2021. In addition, the MBTA will be improving accessibility at many of the currently inaccessible Green Line stations over the next decade.

# 2.1.2 Bus Rapid Transit

The Silver Line (SL) consists of five bus rapid transit routes. SL1 serves downtown Boston, the Seaport, and Boston Logan International Airport. SL2 connects South Station and the Seaport. SL3, which opened in 2018, connects South Station to the Airport, East Boston, and Chelsea. SL4 and SL5 both serve downtown Boston, the South End, and Roxbury.

# 2.1.3 Bus and Trackless Trolley

The MBTA has more than 170 bus routes and four electric trackless trolley routes that serve 44 municipalities. All MBTA buses are accessible. Close to the urban core, buses provide crosstown service and feeder service to rapid transit stations. Buses operating outside of the urban core provide local service, feeder service to rapid transit and some commuter rail branches, and express service to Boston.

#### 2.1.4 Commuter Rail

The MBTA's commuter rail system consists of 12 radial lines. There is also seasonal service to Foxborough for special events, to Wachusett Mountain via the Fitchburg Line in the winter, and weekend service to Hyannis on the Middleborough/Lakeville Line during the summer. There are 141 commuter rail stations, 32 of which are not accessible. The commuter rail system directly serves 81 municipalities in Massachusetts and Rhode Island.

# 2.1.5 Commuter Ferry

The MBTA operates two ferry routes: one between the Charlestown Navy Yard and Long Wharf in downtown Boston, and one between downtown Boston and Hingham. The latter offers two services: one connecting Long Wharf, the Airport, Hull, and Hewitt's Cove in Hingham, and the other connecting Rowes Wharf in downtown Boston and Hewitt's Cove.

### 2.1.6 Paratransit

The RIDE is MBTA's door-to-door, shared-ride, paratransit service for people who have a disability that prevents them from using the agency's fixed-route services. The RIDE is an advance-request service that operates vans and sedans in 58 municipalities, generally between 5:00 AM and 1:00 AM. The MBTA is running on-demand paratransit pilots with Uber, Lyft, and Curb Mobility. The RIDE customers are able to book rides directly from their smartphones.

# 2.2 Regional Transit Authorities

# 2.2.1 Cape Ann Transportation Authority (CATA)

CATA serves the Cape Ann-area towns of Gloucester and Rockport, and provides additional service to Danvers, Essex, and Ipswich. CATA's fixed-route service consists of six routes. CATA's dial-a-ride service provides door-to-door transportation for people 60 years of age and older and adults who have a disability. This service is available in Gloucester and Rockport, and for organized trips outside of the Cape Ann region. CATA service operates entirely within the MPO region.

# 2.2.2 Greater Attleboro Taunton Regional Transit Authority (GATRA)

GATRA operates fixed-route service in Attleboro, Taunton, Duxbury, Foxborough, Franklin, Kingston, Mansfield, Marshfield, Middleborough, Norfolk, North Attleboro, Norton, Plainville, Plymouth, Raynham, Scituate, Seekonk, Wareham, and Wrentham. It also operates shuttle services to MBTA stations in Bellingham, Franklin, Norton, Mansfield, Medway, Middleborough, and Pembroke. The agency operates 34 routes (not including route variations), seven of which connect with commuter rail stations. GATRA also operates routes that link residents of Duxbury, Hanover, Kingston, Marshfield, Pembroke, Plymouth, and Scituate to Boston and South Shore-area hospitals. GATRA provides dial-a-ride service for people with disabilities, and for seniors ages 60 years and older.

# 2.2.3 MetroWest Regional Transit Authority (MWRTA)

MWRTA operates 17 fixed-route services, along with five commuter shuttles and one hospital shuttle, in and between the municipalities of Ashland, Dover, Framingham, Holliston, Hopkinton, Hudson, Marlborough, Natick, Sherborn, Southborough, Sudbury, Wayland, Wellesley, and Weston. MWRTA also provides Americans with Disabilities Act (ADA) paratransit service in these towns for those who cannot independently access the fixed-route services.

# 2.2.4 Montachusett Regional Transit Authority (MART)

MART provides public transportation to 22 municipalities in north-central Massachusetts; included in those municipalities are Stow, Bolton, Boxborough, and Littleton, which are also within the MPO region. It operates 12 local bus routes, five regional bus routes, and shuttles that provide connections to commuter rail, Fitchburg State University, and Lunenburg Town Hall. ADA-eligible paratransit service is available in the same area served by fixed-route service. MART also provides Councils on Aging (COA) services in all of its member communities except Royalston.

## 2.2.5 Brockton Area Transit (BAT)

BAT provides service to the South Shore and Greater Brockton area. Of the 10 municipalities that are served by BAT, two are in the MPO region (Canton and Rockland). BAT also runs a fixed-route bus service from Brockton to Ashmont Station on the Red Line.

# 2.2.6 Lowell Regional Transit Authority (LRTA)

LRTA serves 14 municipalities, three of which are in the MPO region—Acton, Maynard, and Carlisle. Service is also provided to the Burlington Mall and Lahey Clinic in Burlington and the Wilmington Commuter Rail Station. LRTA also provides curb-to-curb ADA paratransit service to people with disabilities who are unable to use the fixed-route bus service, as well as a curb-to-curb service to seniors within the LRTA service area who are 60 years of age or older.

# 2.2.7 Merrimack Valley Regional Transit Agency (MVRTA)

MVRTA serves 14 municipalities; the only one in the Boston region is North Reading, which receives MVRTA's Ring & Ride service. Ring & Ride is for North Reading residents who are 60 years of age or older or disabled veterans of any age for door-to-door medical appointments. MVRTA also provides medical transportation on Mondays, Tuesdays, and Thursday to several Boston area hospitals. In addition, MVRTA runs two commuter services to Boston: one from North Andover, and one from Methuen, Lawrence, and Andover.

# 2.3 Massachusetts Port Authority (Massport)

Massport operates several transit services to the port and airport facilities that the agency operates. Within the Boston region, these include the following services:

 Logan Express Bus: Provides service between the Boston Logan International Airport and five locations—Back Bay in Boston, Braintree, Framingham, Peabody, and Woburn. All buses are accessible. • **Logan Shuttle:** Complimentary shuttle bus service between airline terminals, the Blue Line's Airport Station, the Water Transportation Dock, Rental Car Center, and parking garages. All buses are accessible.

# 2.4 Transportation Management Associations (TMA)

ATMA is a membership-based coalition of businesses, universities and other institutions, and municipalities that work together to provide transportation solutions for commuters. The transit services listed below are funded by each TMA, and provide transportation for employees of the TMA membership and sometimes for members of the public.

### 2.4.1 Alewife TMA

The Alewife TMA serves the area around Alewife Station in Cambridge. The TMA operates the Alewife Station Loop Shuttle, which connects area business with Alewife Station, and the Burlington-to-Alewife Shuttle, which connects Burlington, Billerica, Woburn, and Lowell to Alewife Station.

### 2.4.2 Charles River TMA

The Charles River TMA serves Cambridge-area residents and businesses. The TMA operates the EZRide Shuttle, which connects the Cambridgeport and Kendall Square neighborhoods in Cambridge with the Lechmere, Science Park, and North Stations on the Green Line.

#### 2.4.3 CrossTown Connect

CrossTown Connect (CTC) serves the municipalities of Westford, Littleton, Acton, Boxborough, Concord, Maynard, Sudbury, and Westford. CTC provides the following transit services:

- **Commuter Rail Shuttles:** Two services connect to the South Acton Commuter Rail Station, one service connects several employers with the Littleton/Route 495 commuter rail station, and one service connects downtown Maynard and Acton with the South Acton Commuter Rail Station.
- **COA Vans:** CTC operates COA vans for Acton, Boxborough, Littleton, and Maynard. They are open to people 60 years of age and older.
- MinuteVan Dial-A-Ride: Serves Acton, Boxborough, Littleton, Maynard, medical facilities in Concord, and other select locations and is open to all riders ages 12 years and older. The MinuteVan may be requested for any purpose. All vehicles are accessible.
- **Road Runner:** A curb-to-curb shared van open to all people ages 60 and older and people with disabilities within Acton, Boxborough, Littleton, and Maynard.

# 2.4.4 Medical Academic and Scientific Community Organization (MASCO)

MASCO serves medical and science-related businesses and their employees in the Longwood Medical Area (LMA) of Boston. MASCO operates eight shuttles that serve employees who work in the LMA. Most require passengers to be employees of MASCO member institutions. Three are park-and-ride shuttles (Chestnut Hill Lot, The Fenway, and Wentworth Lot), three connect to transit stations (JFK/UMass Station, Midday Wentworth-Ruggles-JFK combo, and Ruggles Station), and two operate between employers (Harvard Chan-Landmark and M2 Cambridge-HMS).

## 2.4.5 MetroWest/495 TMA

The MetroWest/495 TMA serves employers and residents of the Framingham region. The TMA operates the MetroWest Express, which connects the Back Bay neighborhood of Boston with Framingham-area employers.

### 2.4.6 Middlesex 3TMA

Middlesex 3 TMA serves nine municipalities; Lexington, Bedford, and Burlington are within the Boston MPO region. Two shuttles provide reverse-commute commuter service to rapid transit stations. One service connects Alewife Station with Burlington, and the other service connects Haymarket Station and Alewife Station to several employers in Bedford and Billerica.

# 2.4.7 Neponset Valley TMA

The Neponset Valley TMA serves the municipalities of Canton, Dedham, Foxborough, Norwood, and Westwood. It operates the following services:

- RaiLink Shuttle: Serves only employees of Computershare and Reebok, connecting them to the Quincy Adams, Ashmont, and Mattapan Stations on the Red Line and the 128 Commuter Rail Station.
- **University Avenue Shuttle:** Serves only employees of Eversource and the tenants of 690 Canton Street and 101 Station Drive, connecting them to the 128 Commuter Rail Station.

## 2.4.8 North Shore TMA

The North Shore TMA covers Beverly, Danvers, Lynn, Peabody, and Salem. It operates the North Shore Wave shuttle that connects the MBTA commuter rail station at Beverly Depot to businesses at Cummings Center, Trask Lane, and Cherry Hill Drive.

## 2.4.9 Route 128 Business Council

The Route 128 Business Council provides employee shuttles for member businesses. They serve municipalities along the Route 128 corridor. Seven shuttles connect businesses with the Alewife Station on the Red Line, two shuttles connect residents with Waltham Center, and one shuttle connects Needham Crossing to the Newton Highlands Station on the Green Line.

# 2.4.10 Transportation Solutions for Commuters (TranSComm)

TranSComm shuttles serve patients, students, and employees at the Boston University Medical Campus. It operates one shuttle that serves patients (HealthNet Shuttles) and two shuttles that serve employees and students (Evening Transit "T" Shuttle and Boston Veterans Administration Shuttle).

# 2.5 Private Nonprofit Services

Some nonprofit organizations and local private institutions, such as universities and hospitals, also operate transit services in the region. They typically operate shuttles specifically for their employees and/or patients or students between their various campuses and/or nearby neighborhoods. Smaller services also provide local transportation for seniors or people with disabilities. Private for-profit senior care companies and taxi companies may also provide transportation around the region. While these are too numerous to list here, massridematch.org provides information about these and other transportation providers.

# 2.5.1 Medical Services for Patients or Employees

- Boston Medical Center (BMC): For its patients, BMC provides free Uber rides
  to and from several Boston neighborhood health centers and a shuttle to the
  East Boston Neighborhood Health Center. BMC also provides the Inner Campus
  Shuttle between BMC buildings for patients. For faculty, staff, and students,
  BMC operates the Evening Shuttle on request to five MBTA stations and South
  End neighborhood locations within one mile of BMC, the Boston VA Medical
  Center Shuttle, and the Boston University Charles River Campus.
- Cambridge Health Alliance (CHA): CHA provides free shuttles between Cambridge and Somerville Hospital campuses and several CHA primary care locations.
- **Lemuel Shattuck Hospital:** The Lemuel Shattuck Hospital operates a shuttle from Forest Hills Station on the Orange Line to the hospital.
- **McLean Hospital:** McLean Hospital operates a shuttle for patients between its campus in Belmont and the commuter rail station at Waverly Square in Belmont.

- Partners Healthcare: Partners Healthcare operates shuttles for visitors, patients, and employees of its medical facilities in and around Boston. Some shuttles serve visitors and patients, while others only serve employees. The shuttles serve Brigham and Women's Hospital, Massachusetts General Hospital and affiliated community health centers, Cooley Dickinson Hospital, Massachusetts Eye and Ear, Newton-Wellesley Hospital, Spaulding Rehabilitation Hospital, and Partners HealthCare.
- American Cancer Society Road to Recovery Program: This service is open only to cancer patients traveling to or from a cancer-related medical appointment. The service is available in all municipalities in the Boston region.

### 2.5.2 University-Contracted Shuttle Services

- **Boston College:** Boston College operates several shuttles, connecting the main campus to Cleveland Circle Station on the Green Line, the Boston College Newton Campus, and Brighton.
- **Boston University:** Boston University operates a shuttle between the Boston University School of Medicine and the main campus.
- **Brandeis University:** Brandeis University operates four shuttles connecting the university to various neighborhoods in Waltham, the Waltham Commuter Rail Station, and Harvard Square in Cambridge.
- Harvard University: Harvard University runs nine intercampus shuttles, an ondemand evening van service, and an on-demand van service for people with disabilities.
- Lesley University: Lesley University operates intercampus shuttle services.
- Massachusetts Institute of Technology (MIT): MIT operates four intercampus shuttles, one of which also connects the campus to North Station and Lechmere Station on the Green Line; a shuttle to and from Boston Logan International Airport; weekend shuttles to several major grocery stores; and a shuttle to MIT's Lincoln Laboratory in Lexington.
- **Tufts University:** Tufts University operates intercampus shuttles, and shuttles from the main campus to Boston Avenue in Medford and to Davis Square in Somerville.
- University of Massachusetts Boston (UMass Boston): UMass Boston
  operates a shuttle between the campus and the JFK/UMass Station on the Red
  Line.
- Wellesley College: Wellesley operates the Exchange Bus service to MIT, with
  connections to Back Bay and MBTA subway stations; a shuttle that connects
  the three Wellesley campuses; the Senate Bus that connects to the Riverside
  Station on the Green Line and service to Cambridge and Boston; and the Natick
  Movie-Mall Shuttle.

### 2.6 Long-Distance Transit Providers

Many private, for-profit transit operators serve the Boston region. The following carriers make stops in the Boston region:

- Amtrak: Amtrak provides daily rail service to Framingham, Springfield, and points west from Boston's South Station on its Lake Shore Limited line. The Downeaster line runs multiple times a day to Woburn, Haverhill, and points north from Boston's North Station.
- **Bloom Bus:** Bloom Bus provides commuter bus service from Taunton, Raynham, Easton, and West Bridgewater.
- **Boston Express:** Boston Express provides commuter bus service to South Station and Boston Logan International Airport, from Concord, NH, with stops in Manchester, NH, North Londonderry, NH, and Salem, NH. It also provides service to South Station and Boston Logan International Airport from Manchester, NH, with stops in Nashua, NH, and Tyngsborough, MA.
- **C&J**: C&J offers bus service to Boston Logan International Airport from Dover, NH, with stops in Portsmouth, NH, and Newburyport, MA. It also offers bus service to South Station from Portsmouth, NH, and Newburyport, MA.
- **Coach Company:** Coach Company provides commuter bus service to South Station from Boxford, Georgetown, Peabody, and Topsfield.
- **Concord Coach Lines:** Concord Coach Lines provides bus service from Boston to points in New Hampshire and Maine.
- **Dartmouth Coach:** Dartmouth Coach provides commuter bus service from Hanover, NH, to South Station and Boston Logan International Airport, with stops in Lebanon, NH, and New London, NH.
- **DATTCO:** DATTCO provides commuter bus service between Boston, Fairhaven, New Bedford, and UMass Dartmouth.
- **Greyhound Lines:** Greyhound offers long-distance bus service between Boston and many points north, south, and west.
- **Peter Pan Bus Lines:** Peter Pan provides long-distance bus service between Boston and many cities, including Hartford, CT, Hyannis, Springfield, Framingham, and Woods Hole. It also provides service to Boston Logan International Airport.
- Plymouth & Brockton Street Railway Company: The Plymouth & Brockton Street Railway Company provides commuter bus service from Boston to Plymouth and Hyannis, as well as to Boston Logan International Airport.
- **Yankee Line:** Yankee provides commuter bus service from Acton and Concord to Copley Square in Boston, twice in the morning and twice in the evening.
- Boston Harbor Cruises Ferry Services: Boston Harbor Cruises operates ferry service May through October between Boston and Salem and between Boston and Provincetown, a Salem Harbor shuttle between June and September, and an on-demand, year-round water taxi service between Boston Logan International Airport and the Boston waterfront, with many stops in-between.

### 2.7 Municipal Services

Locally, many municipalities offer transportation services for seniors and/or people with disabilities. Municipal COAs provide support services to seniors, families, and caregivers, and some offer transportation services for these populations. An online COA directory provides a list of COAs by location. Some municipalities also offer local transportation for all residents, such as Lexington's Lexpress bus.

### 2.8 Volunteer Driver Programs

Some COAs and nonprofit human service organizations also operate volunteer driver programs, such as those listed below:

- **FriendshipWorks:** Volunteers provide door-through-door assistance for seniors and people with disabilities. The organization serves residents of Boston and Brookline.
- Independent Transportation Network of Greater Boston: Volunteer drivers
  provide door-to-door trips of any type to seniors and people 60 years and
  older. Drivers are reimbursed for mileage. The program serves the residents
  of Ashland, Brookline, Framingham, Marlborough, Natick, Needham, Newton,
  Southborough, Waltham, Watertown, Wellesley, and the Boston neighborhoods
  of Allston, Brighton, Fenway, Hyde Park, Jamaica Plain, Roslindale, and West
  Roxbury.
- **Jewish Family Service MetroWest:** Volunteers provide transportation to and from medical appointments for seniors in the MetroWest region.
- Mystic Valley Elder Services: Operates TRIP Metro North, a free passengercontrolled program for seniors and people with disabilities. Passengers make driving arrangements with whomever they choose; those drivers are reimbursed monthly for mileage. The program serves residents of Chelsea, Everett, Malden, Medford, Melrose, North Reading, Reading, Revere, Stoneham, Wakefield, and Winthrop.
- Municipal Volunteer Programs: Some municipalities coordinate programs for volunteers to provide transportation for seniors and people with disabilities. (Note that this may not be a complete list as these programs may evolve.)
  - Arlington COA
  - Lincoln COA
  - Needham Community Council
  - Somerville-Cambridge Elder Services
  - Wellesley COA

• RSVP Rides for Veterans: Volunteers provide rides for veterans to medical appointments and other trips. In the MPO region, it serves Boston, Braintree, Brookline, Canton, Cohasset, Dedham, Dover, Foxborough, Franklin, Holbrook, Medfield, Medway, Millis, Milton, Needham, Norfolk, Norwood, Quincy, Randolph, Sharon, Walpole, Wellesley, Westwood, Weymouth, and Wrentham.





### **CHAPTER 3—DEMOGRAPHIC ANALYSIS**

This chapter provides information about seniors and people with disabilities in the Boston region. The data show the share of these populations in the region using the most recent data from the US Census Bureau as well as demographic projections for 2040. An understanding of current and changing demographics about these populations provided important background information for identifying unmet transportation needs when conducting public engagement throughout the region.

### 3.1 Today's Demographics

Federal Transit Administration (FTA) guidance defines a senior as an individual who is 65 years old or older. In the Boston region, 13.4 percent of the population falls within this definition of a senior. Figure 3-1 shows the population ages 65 years old and older, by municipality. As of 2010, Boxborough has the fewest number of seniors, with 421 individuals, while Boston has the most, with 62,237 individuals. Figure 3-2 shows the share of the population in each municipality who are seniors, ranging from 7.9 percent in Hopkinton to 23.1 percent in Rockport.<sup>5</sup>



Figure 3-1
Population Ages 65 and Older, by Municipality

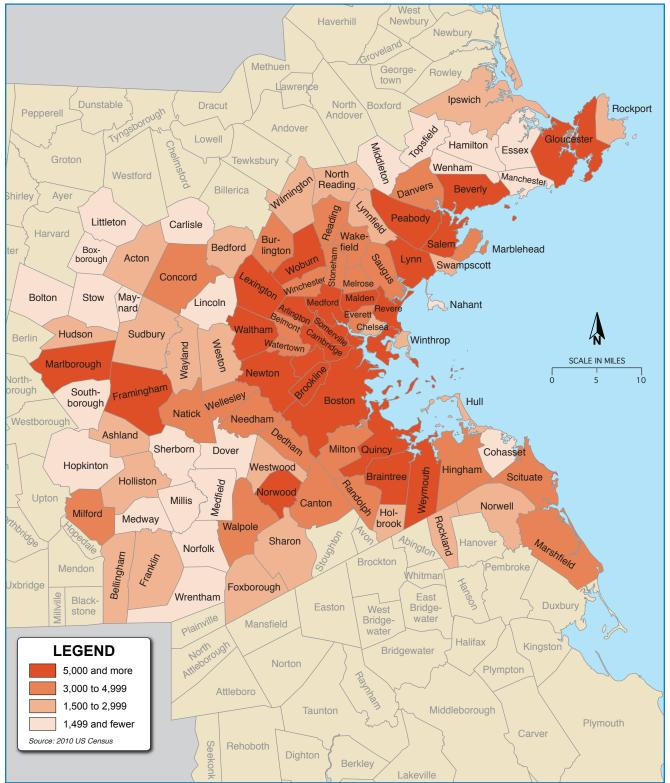
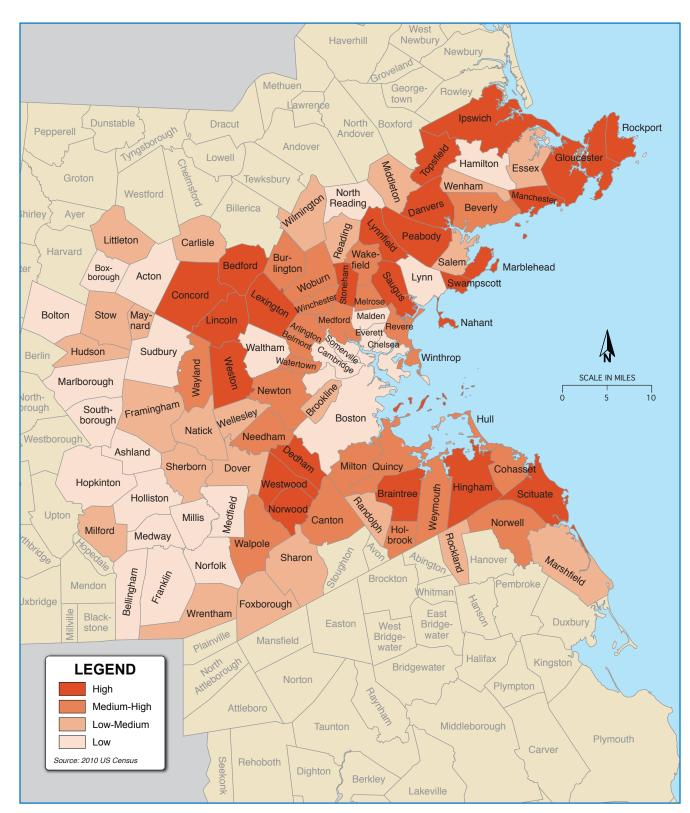


Figure 3-2
Share of the Population Ages 65 and Older, by Municipality

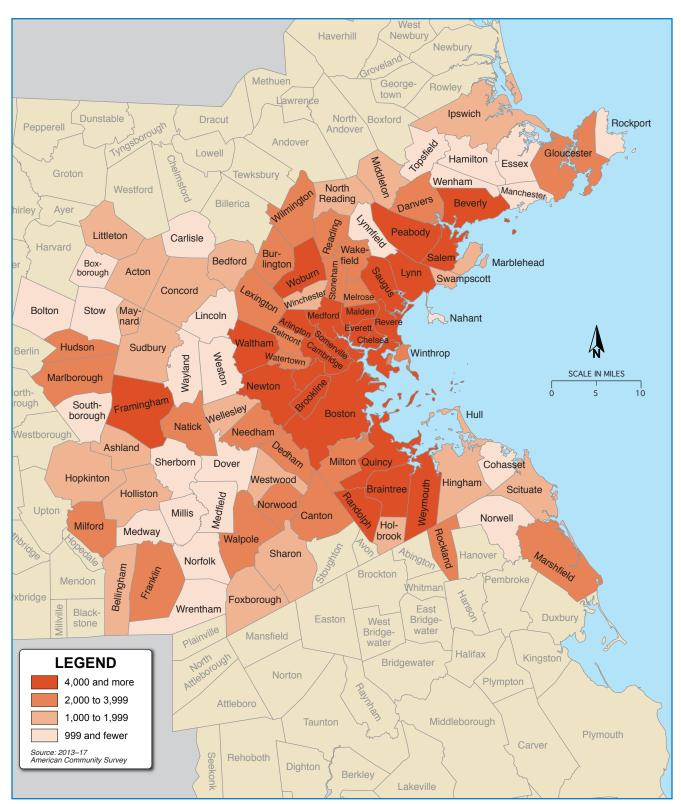


In the Boston region, a total of 459,866, or 10.4 percent of the population, reported having a disability on the 2013–17 American Community Survey (ACS).<sup>6</sup> Figure 3-3 shows the number of people in each municipality that report having a disability. According to the 2013–17 ACS, this ranges from 246 individuals in Sherborn to 81,362 individuals in Boston. Boxborough has the lowest share of people with disabilities, with five percent, while Holbrook has the highest share, with 16.7 percent. Figure 3-4 shows the share of the population in each municipality that has a disability.



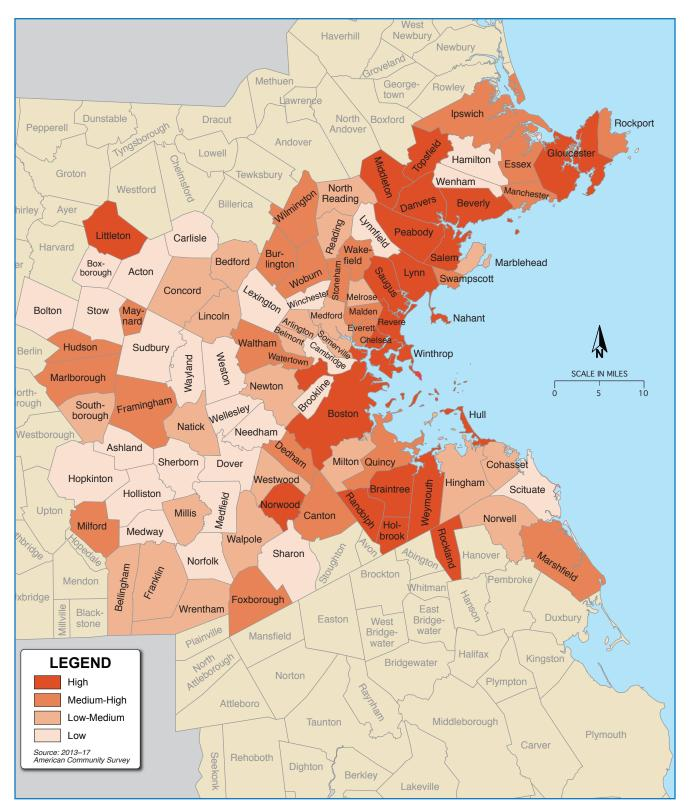
<sup>6</sup> People with disabilities are those who self-identify as having one or more of the following physical and/ or mental disabilities: hearing difficulty, vision difficulty, cognitive difficulty, ambulatory difficulty, self-care difficulty, or independent living difficulty.

Figure 3-3
Population with Disabilities, by Municipality



3-7 • 2019 Coordinated Public Transit-Human Services Transportation Plan

Figure 3-4
Share of the Population with Disabilities, by Municipality



Seniors in the Boston region are more likely than the rest of the population to have a disability. About one-third of seniors have a disability, compared to the 7.6 percent of people between the ages of 18 and 64 and the 3.9 percent of people under age 18 who have disabilities. Table 3-1 shows the MPO population with disabilities broken out by age cohort.

Table 3-1
Boston Region MPO Population with Disabilities by Age Cohort

AGE COHORT	TOTAL POPULATION <sup>a</sup>	POPULATION WITH DISABILITIES	PERCENT OF AGE COHORT POPULATION WITH DISABILITIES
Younger than Age 18	641,335	24,696	3.9%
18 to 64 Years	2,118,790	161,488	7.6%
65 Years and Older	459,866	148,743	32.3%
TOTAL	3,219,991	334,927	N/A

<sup>&</sup>lt;sup>a</sup> Disability status is determined only for the noninstitutionalized population.

MPO = Metropolitan Planning Organization. N/A = not applicable.

Source: 2013-17 American Community Survey.

### 3.2 Demographic Projections

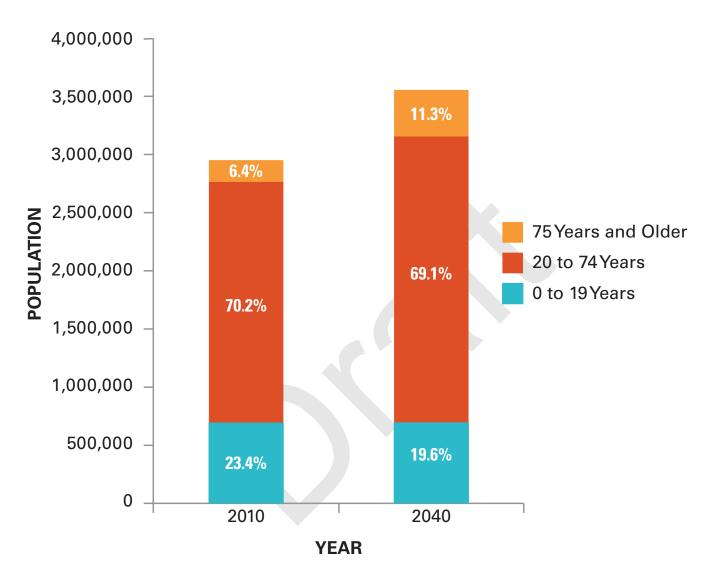
Demographic projections completed for *Destination 2040* by the Metropolitan Area Planning Council (MAPC) and the University of Massachusetts Donahue Institute show that the share of the population 75 years of age and older is projected to increase between 2010 and 2040. Figure 3-5 shows the current and projected age cohort breakdowns of the population living in households in 2010 and 2040. All three age cohorts are projected to increase in total population size; however, the share of the population 75 years of age and older is projected to increase the most, from 6.4 percent to 11.3 percent of the population in the Boston region.

<sup>7</sup> The demographic projections developed for the Long-Range Transportation Plan identify seniors as the population 75 years of age or older.

<sup>8</sup> The population that lives in a household differs from the total population. The total population count includes people who live in group guarters, while the population living in a household does not.

3-9 • 2019 Coordinated Public Transit-Human Services Transportation Plan

Figure 3-5
Population Projections by Age Cohort, 2010 and 2040



Source: Data from the University of Massachusetts Donahue Institute and the Metropolitan Area Planning Council.

Demographic projections are not available for people with disabilities. However, as Table 3-1 shows, approximately one-third of seniors have a disability. With a projected increase in the share of the population in this age cohort, the share of the population with disabilities may increase as well. These data suggest that transportation providers in the Boston region will increasingly have to plan for the transportation needs of seniors and people with disabilities as they make up an increasing share of the region's population. These patterns are likely to shape the demand for transportation by increasing the need for transportation that serves seniors and people with disabilities into the foreseeable future.







# CHAPTER 4—IDENTIFYING UNMET TRANSPORTATION NEEDS, STRATEGIES TO ADDRESS THEM, AND PRIORITIES FOR IMPLEMENTATION

Chapters 2 and 3 provide the background information necessary to understand existing and likely future conditions of mobility for seniors and people with disabilities in the Boston region. To fully identify unmet transportation needs and suitable solutions to address them, Metropolitan Planning Organization (MPO) staff conducted a public engagement process based on this understanding of existing conditions and projected demographic changes. This chapter describes the public engagement activities conducted and the key findings that led to the identification of unmet needs, strategies, and priorities for mobility improvements for seniors and people with disabilities in the Boston region.

# 4.1 Project and Recipient Section 5310 Program Eligibility Requirements

Projects eligible for the Section 5310 program include both traditional capital projects and nontraditional projects. Federal Transit Administration (FTA) defines eligible traditional capital projects as those planned, designed, and carried out to meet the special transportation needs of seniors and people with disabilities when public transit is insufficient, inappropriate, or unavailable. FTA defines eligible nontraditional projects as those that exceed transportation services required under the Americans with Disabilities Act (ADA); improve access to fixed-route service and decrease reliance on ADA-complementary paratransit service by people with disabilities; or provide alternatives to public transit that assists seniors and people with disabilities with transportation. At least 55 percent of program funds must be used for traditional projects. The remaining 45 percent may be used for nontraditional projects.

FTA guidance provides some examples of eligible traditional and nontraditional projects. These may include one or more of the following projects:

- Traditional capital projects
  - Rolling stock
  - Passenger facilities such as the purchase and installation of benches and shelters
  - Support facilities and equipment, such as computer hardware, dispatch systems, and fare collection systems
  - Lease of equipment when a lease is more cost-effective than a purchase
  - Acquisition of transportation services under a contract, lease, or other arrangement
  - Mobility management and coordination programs among public transit providers
  - Capital activities to support ADA-complementary paratransit service, if the service is provided by an eligible recipient or subrecipient
- Nontraditional projects
  - Travel training
  - Volunteer driver programs
  - Accessibility improvements to transit stations beyond those required
  - Wayfinding improvements
  - The incremental cost of providing same-day or door-to-door service
  - Vehicles that support accessible ride-sharing, taxi, and/or vanpooling programs
  - Programs that support administration and expenses related to voucher programs

Direct recipients of Section 5310 program funding must be states or local government authorities while private, nonprofit organizations and other entities that operate public transit services are allowed to be subrecipients.

### 4.2 Purpose and Approach to Public Engagement

The goals of the public engagement activities were to hear directly from seniors and people with disabilities, nonprofit human service organizations, and providers of transportation about the transportation needs of seniors and people with disabilities and to identify potential strategies and actions to address these needs.

Public engagement for this plan consisted of two phases. The first phase was coordinated with the 2019 Long-Range Transportation Plan (LRTP), *Destination 2040*, outreach activities, the purpose of which was to gather input on the transportation needs and priorities in the region. As part of this public engagement process, MPO staff partnered with organizations that work with traditionally underserved populations, including seniors and people with disabilities. Outreach included both in-person events and online surveys.

After completing this first phase, MPO staff assessed the input received and determined that more input from seniors and people with disabilities was needed for the Coordinated Plan, especially input about potential strategies and actions to address unmet transportation needs for those groups. In the second phase of public engagement, staff conducted two types of outreach: in-person events and an online survey. Although this second phase was similar to phase one, it focused more on getting input only from seniors and people with disabilities and people who work at human service agencies or transportation providers. Questions were written to collect more detailed responses about the transportation needs, strategies, and actions that are at the core of the Coordinated Plan.

The following sections describe the two main outreach approaches—in-person events and online engagement—conducted during the two phases of public engagement.

### 4.2.1 In-person Public Engagement Events

In phase one, in-person public outreach events involved collaborating with local organizations and municipalities to get their input and input from the people they serve. Some events held as part of the LRTP's public engagement process involved partners that had a broad interest in transportation beyond just mobility for seniors and people with disabilities.

<sup>9</sup> Collectively, this input was gathered into a Needs Assessment. The Needs Assessment was used to develop goals and objectives for the MPO that help guide the prioritization of MPO investments, as well as investment programs that lay out of the types of projects that the MPO will fund.

Examples of events held during phase one include meetings with subregional councils that are coordinated by the Metropolitan Area Planning Council (MAPC) that bring interested parties together to discuss planning issues in their subregion. <sup>10</sup> At other events, the MPO partnered with human service organizations who work directly with seniors and people with disabilities. These organizations included the Boston Disability Commission; the Neponset Valley Transportation Management Association (TMA); the Boston North Regional Coordinating Council; LivableStreets; and Transportation Resources, Information, Planning and Partnership for Seniors. At all of these events, staff specifically asked about transportation needs, and strategies to address those needs, for seniors and people with disabilities.

In phase two of public engagement, staff collaborated with Regional Coordinating Councils (RCC) in the Boston region to get input from their members. <sup>11</sup> Engaging with RCCs was critical for receiving input from representatives from a cross section of organizations that serve seniors and/or people with disabilities. Staff visited four RCCs in the MPO region: Neponset Valley RCC (in a joint meeting with the Neponset Valley Suburban Mobility Working Group—Health and Human Services Subcommittee); the Boston North RCC; the Boston Area RCC; and the Minuteman RCC (in a joint meeting with CrossTown Connect).

### 4.2.2 Online Public Engagement

During phase one of online engagement, follow-up surveys were sent to organizations with which MPO staff had partnered on in-person events to get input from their constituents and members who may not have had a chance to participate in the in-person meetings. The surveys specifically asked about the transportation needs of traditionally underserved populations in the MPO's region, including seniors and people with disabilities (see Appendix B).

During the second phase of online engagement, MPO staff sent a survey that asked open-ended questions about transportation needs and potential strategies and actions to meet these needs (see Appendix B). The survey was distributed broadly through the MPO's email channels, Twitter, and partner organizations that distributed it to their contacts. This second survey helped MPO staff reach the goal of reaching seniors and people with disabilities; 45 percent of respondents identified as such. Staff also received significantly more input on potential strategies and actions to meet transportation needs.

<sup>10</sup> There are eight subregions within MAPC. A map of these subregions can be found at mapc.org/get-involved/subregions/.

<sup>11</sup> RCCs are voluntary coalitions of transportation providers, human service organizations, advocates, and planners who collaborate to identify and address regional community transportation needs. Each RCC provides an open forum for the exchange of information and sets its own priorities based on member interests and regional needs. More information about RCCs can be found at mass.gov/service-details/regional-coordinating-councils-for-community-transportation.

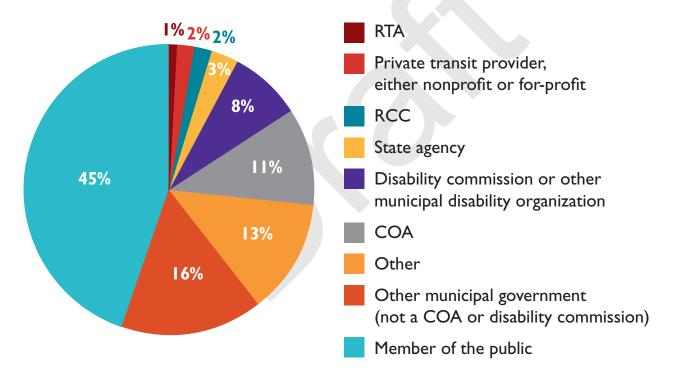
<sup>12</sup> These partner organizations included the RCCs, MassMobility, and MAPC.

### 4.3 Findings from Public Engagement: Respondents

MPO staff received 444 comments from the Coordinated Plan survey (from 132 completed surveys) and 124 comments from the *Destination 2040* survey. Further, staff gathered 191 comments related to the transportation needs and strategies of seniors and people with disabilities at in-person meetings in phase one and 155 comments at in-person meetings in phase two.

Figure 4-1 shows the affiliation of respondents to the survey conducted during the second phase.<sup>13</sup> As noted above, 45 percent of respondents to the phase two surveys were from members of the public. A further 27 were from a municipal government.

Figure 4-1
Respondent Affiliation for the Survey Conducted in the Second Phase



COA = Council on Aging. RCC = Regional Coordinating Council. RTA = Regional Transit Authority. Source: Boston Region MPO.

<sup>13</sup> Respondent affiliation was not gathered for the survey used in phase one.

Survey respondents were also asked about their background. Thirty percent responded that they have a disability, which is significantly higher than the 10 percent MPO region average. Fifty-five percent said that they were 65 years old or older, which is also higher than the MPO region average of 6.7 percent.

Further, 7.6 percent said they identified as a race other than White and one percent identified as Hispanic or Latino/a/x. Seventeen percent said their annual income was less than \$45,000 (which is the MPO's threshold for low income). <sup>14</sup> Finally, 62 percent of respondents were women and 32 percent of respondents were men (one percent specified "other" and five percent selected "prefer not to answer").

### 4.4 Findings from Public Engagement: Needs and Strategies

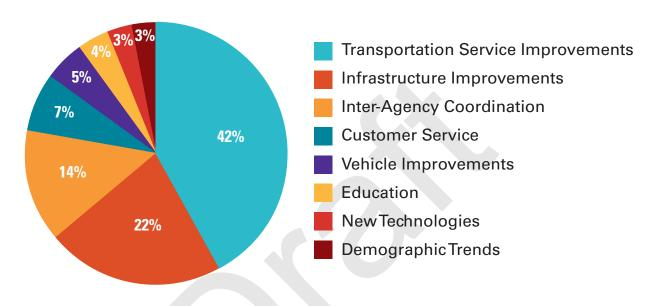
This section summarizes the transportation needs and potential strategies and actions to address those needs as identified through public engagement. Input from the public was organized into one of the nine topic areas described below, and grouped by whether it identified an unmet transportation need or identified a potential strategy to meet those needs. Both needs and strategies were grouped into the following topic areas:

- **New Technology** comments relate to technologies that are changing, or that may change, how people access and use transportation (such as cell phone apps, automated vehicles, and transportation network companies).
- **Customer Service** comments relate to customer service provided by transportation operators, including driver behavior and communication with passengers.
- **Demographic Trend** comments relate to demographic trends that may affect transportation needs in the future.
- **Education** comments relate to educational and training opportunities around using public transit.
- **Infrastructure Improvement** comments relate to maintaining existing or constructing new transportation infrastructure.
- **Inter-Agency Coordination** comments relate to coordination between transportation providers.
- **Transportation Service Improvement** comments relate to the expansion of public transit services (including new transit routes, frequency, and operating hours).
- Vehicle Improvement comments relate to the accessibility of vehicles.

<sup>14</sup> The Boston Region MPO considers a person to be low income if they live in a household in which the annual household income is less than or equal to 60 percent of the region's median household income. This threshold comes out to be \$45,392.

Figure 4-2 shows the breakdown of comments (relating either to needs or strategies and actions) in each topic area. Forty-two percent of the comments relate to transportation service improvements, the most common topic. The second most common topic area was infrastructure improvements at 22 percent. The least common were the demographic trends and new technologies topic areas at three percent each.

Figure 4-2
Share of Comments by Topic Area



Source: Boston Region MPO.

Table 4-1 summarizes the transportation needs and potential strategies and actions that fall into each topic area identified through public engagement.





9 Coordinated Public Transit-Human Services Transportation Plan

Table 4-1
Summary of Unmet Transportation Needs for Seniors and People with Disabilities and Potential Strategies and Actions to Address these Needs

TOPIC AREA	TOPIC AREA DESCRIPTION	UNMET TRANSPORTATION NEEDS	POTENTIAL STRATEGIES AND ACTIONS
New Technologies	Input that relates to technologies that are changing, or that may change, how people access and use transportation (such as cell phone apps, automated vehicles, and TNCs)	<ul> <li>Assistance with navigating transportation apps</li> <li>No access to a smartphone and so inability to access apps with which to use TNCs</li> </ul>	<ul> <li>Pursue public-private collaborations to provide more reliable and affordable services, such as with TNCs</li> <li>Use technology to provide customers better access to real-time information, such as through apps or at transit stops</li> <li>Provide on-demand transportation services that do not require smart phones</li> </ul>
Customer Service	Input that relates to customer service provided by transportation operators, including driver behavior and communication with passengers	<ul> <li>Greater sensitivity from drivers to the needs of seniors and people with disabilities</li> <li>Information about available transportation options</li> <li>Transit service announcements at stations and on-board vehicles in non-English languages</li> <li>Better customer service from TNC operators</li> <li>Signage that is easier to read by people with visual impairments, and audio announcements that are easier to hear</li> </ul>	<ul> <li>Provide training for transit vehicle drivers to help them become better aware of how to help seniors and people with disabilities use public transit</li> <li>Provide a one-stop contact to call to get information about available transit services</li> <li>Develop volunteer services to assist patients going to medical appointments</li> </ul>
Demographic Trends	Input that relates to demographic trends that may affect transportation service in the future	<ul><li>Aging population</li><li>Increasing number of older workers</li></ul>	<ul> <li>A large aging population means there is a need for more public transit options to serve this population's needs</li> <li>People are working longer; transit should accommodate that trend</li> </ul>
Education	Input that relates to educational and training opportunities around using public transit	<ul> <li>Training opportunities to help seniors and people with disabilities learn to use fixed-route transit</li> <li>Assistance using smart phone apps and other web-based tools</li> </ul>	<ul> <li>Provide training for adult drivers who are giving up their cars to help them transition to using public transit</li> <li>Provide travel training for seniors and people with disabilities to teach them which transportation services are available and how to use them, including training on how to use smart phone apps to access these services</li> <li>Raise the profile of available transportation services for seniors and people with disabilities through innovative advertising</li> </ul>

TOPIC AREA	TOPIC AREA DESCRIPTION	UNMET TRANSPORTATION NEEDS	POTENTIAL STRATEGIES AND ACTIONS
Infrastructure Improvements	Input that relates to maintaining existing or constructing new transportation infrastructure	<ul> <li>Accessible on-street infrastructure, especially sidewalks and street crossings</li> <li>Amenities at bus stops and transit stations, such as lighting, benches, or shelters, as well as accessibility infrastructure, such as ramps</li> <li>Gaps in the sidewalk and bicycle route networks, especially to and from transit stops</li> <li>Maintenance of existing pedestrian infrastructure, including tripping hazards on sidewalks, ADA-accessible ramps, unplowed sidewalks in the winter (especially near bus stops), and faded crosswalks</li> </ul>	<ul> <li>Improve accessibility and comfort at transit stations, with features such as high-level platforms, elevators, escalators, benches, and bus stop shelters</li> <li>Ensure that sidewalks and street crossings leading to bus stops are safe and fully ADA compliant</li> <li>Remove snow on sidewalks and at bus stops</li> </ul>
Inter-agency Coordination	Input that relates to coordination between transportation providers	<ul> <li>Coordination of transit services between municipalities, as municipal boundaries limit the ability of some to access destinations in other towns, especially outside of Boston</li> <li>Coordination of transit services and scheduling between transit providers, especially between RTAs and for those communities at the edge of multiple RTAs</li> <li>Shorter transfer times</li> </ul>	<ul> <li>Improve coordination between RTAs and other transit provider schedules to reduce transfer times and improve overall connectivity between service areas</li> <li>Transit providers could share assets to improve cost efficiencies, such as vans or dispatch systems</li> <li>Develop collaborations between municipalities to organize senior and/or paratransit shuttles that meet a common need</li> <li>Develop collaborations between TNCs and COAs</li> <li>Transit providers could coordinate with medical facilities to arrange patient appointments that align with available public transit</li> <li>Develop regional coordination between COAs to use unused vehicle capacity and increase efficiency</li> <li>Develop more efficient transfer points between RTAs</li> <li>Improve regional coordination between paratransit providers so that users can transfer easily</li> <li>Integrate scheduling among transit and paratransit providers such that riders have easier access to multimodal transportation options, integrated fares, and dynamic scheduling</li> </ul>

(Table 4-1 cont.)

TOPIC AREA	TOPIC AREA DESCRIPTION	UNMET TRANSPORTATION NEEDS	POTENTIAL STRATEGIES AND ACTIONS
Transportation Service Improvements	Input that relates to the expansion of public transit services (including new transit routes, frequency, and	<ul> <li>Non-medical transportation, such as to shopping, jobs, and social events</li> <li>Public transit service beyond the Boston urban core</li> </ul>	Provide dedicated transit service that brings seniors and/or people with disabilities to and from non-medical destinations such as job centers and shopping
	operating hours)	Stops or stations near facilities such as senior centers or housing	Provide direct transit service between senior centers and medical centers
		Service within municipalities that lack public transit for seniors or people with disabilities	Provide longer operating hours for transit to and from COAs and senior centers, especially on weekday evenings and on weekends
		<ul> <li>Connections between major transportation nodes, especially on weekends</li> </ul>	Provide bus service to and from commuter rail and subway stations beyond the morning and evening rush hours
		First- and last-mile connections between transit stations and the passenger's destination or home	Provide transit service for medical trips that can be requested the same day as the medical appointment
		Transit service that connects suburban municipalities (as opposed to service in and out of Boston)	Provide first- and last-mile transit service between major transit stations and final destinations
		Reliable employment transportation for people with disabilities	Align bus, subway, and commuter rail schedules to reduce transfer times
		<ul> <li>Longer operating hours for senior transportation in the evening</li> </ul>	Provide public transit that connects senior centers and housing and train stations
		<ul> <li>On-demand transit for medical trips that need to be taken at</li> </ul>	Add more bus stops at senior housing and senior centers
		short notice	Provide east-west transit service and between municipalities
		Access to medical facilities in nearby communities. Due to limited transit service across municipal boundaries,	Provide more transit service to both Boston-area hospitals and hospitals in the suburbs
		<ul> <li>accessing medical facilities in other towns is challenging</li> <li>Better reliability of existing transit and paratransit services</li> </ul>	Pursue public-private partnerships to provide on-call transportation (such as with TNCs) to provide for same-day transportation needs
		Better alignment of schedules between transit providers	Provide more frequent bus service in suburban communities
		Greater frequency of fixed-route transit services, including senior transportation, commuter rail, and bus services, particularly during off-peak hours	
Vehicle Improvements	Input that relates to the accessibility of vehicles	More vehicles, such as taxis, trains, buses, paratransit, and TNCs, that are accessible to people using all types of	Assign more space on public transit vehicles specifically for seniors and people with disabilities
		assistive mobility devices	Design public transit vehicles so that they are easier to get in and out of for seniors and people with disabilities
			Have more wheelchair-accessible vehicles available in taxi and TNC fleets



2019 Coordinated Public Transit-Human Services Transportation Plan • 4-12

### 4.5 Priorities for Implementation

There are many more possible strategies to address transportation needs of seniors and people with disabilities identified in the Coordinated Plan than there are available resources for immediate implementation. Although it is necessary to prioritize strategies and actions based on available resources, this Coordinated Plan does not attempt to dictate which strategies and actions should receive funding. Rather, it describes priorities for the Boston region based on how frequently needs were identified during the public engagement process as a way for transportation providers to plan for and prioritize their services, including those proposed for Section 5310 program funding. The priorities listed below could help improve coordination between transportation services for seniors and people with disabilities in a cost-effective manner, while expanding transportation options for seniors and people with disabilities.

- Coordinating public transit services. Similar to the findings in the MPO's 2015 Coordinated Plan, the need for enhanced coordination between existing public transit services continues to be a major theme in the input that MPO staff received; therefore, projects aimed at making improvements in this area should remain a priority for human services transportation in the Boston region. Coordination between transit providers, municipalities, and human service organizations could expand the number of destinations available to seniors and people with disabilities, minimize the duplication of services, and produce cost-effective solutions to transportation needs. Successful coordination could also address some needs identified in other topic areas besides Inter-agency Coordination, especially Transportation Service Improvements, if services are expanded to fill in existing needs and gaps.
- **Expanding operating hours.** This was mentioned as a strategy that could enable riders to access destinations that are open later in the day or on weekends. Some respondents noted that longer operating hours would help them get to medical appointments, social events, and shopping destinations.
- Adding new transit routes where they are currently lacking. Respondents were especially interested in those that run east-west, noting that to go to a municipality to the east or west sometimes means going into Boston first, and then back out again.
- Improving accessibility of infrastructure. The most widely proposed strategy for improving transportation infrastructure was to ensure that it was accessible. This could include providing amenities at bus stops such as shelters, and ensuring that sidewalks en route to transit stops are ADA-compliant.

There are many resources in the Boston region that can help transportation providers implement these strategies. Table 4-2 presents a list of some of the state and federal funding that is available from Massachusetts Department of Transportation, the MPO, and MAPC that could conceivably support the implementation of the strategies and

actions listed in this chapter, in addition to the Section 5310 program. This is not a comprehensive list, but acts as a resource for transportation providers. Some sources provide funding directly for capital, operating, and/or mobility management costs, while others provide technical assistance for the development of project ideas.

Table 4-2
State Funding Resources

AGENCY	FUNDING SOURCE	DESCRIPTION	TYPE OF RESOURCE
MassDOT	Community Transit Grant Program	Provides funding for capital and operating expenses and mobility management to improve mobility for seniors and people with disabilities. Includes FTA Section 5310 program funding.	Project implementation
Boston Region MPO	Transportation Improvement Program	Provides funding for transportation infrastructure projects. A portion of total available funding is reserved each year for the Community Connections investment program, which will begin accepting applications for the pilot year of funding in fall 2019. Eligible projects include:  • Initial startup operating costs for first-mile and last-mile connections (which may be in the form of transit, bicycle, or pedestrian connections)  • Parking management  • Wayfinding  • Education	Project implementation
Boston Region MPO and MAPC	Community Transportation Technical Assistance Program	Provides municipal officials with technical advice on local transportation concerns, including safety, bicycle and pedestrian access, parking, and roadway redesign	Technical assistance

(Table 4-2 cont.)

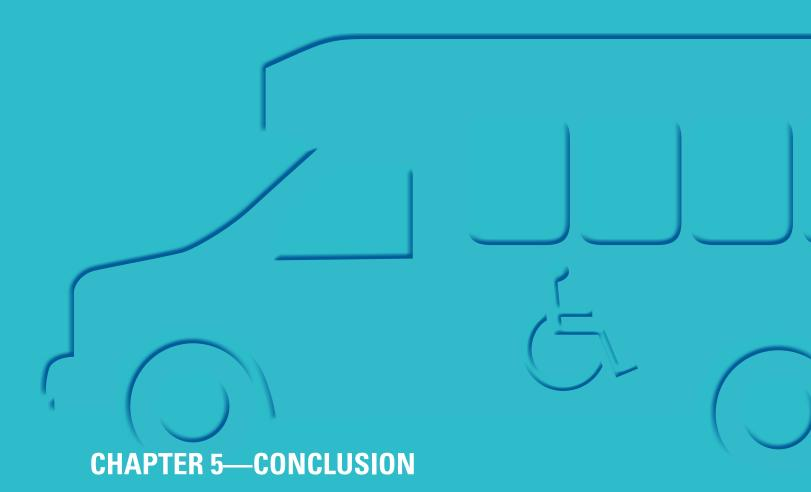
AGENCY	FUNDING SOURCE	DESCRIPTION	TYPE OF RESOURCE
Boston Region MPO	Regional Transit Service Planning Technical Support	Provides RTAs, TMAs, and municipalities with assistance to address transit issues related to route planning, ridership, costeffectiveness, and other service characteristics	Technical assistance
MAPC	Corridor/Subarea Planning Studies	Provides technical assistance to address local parking management and corridor-wide multimodal planning and transit service operations	Technical assistance
MAPC	Alternative-Mode Planning and Coordination	Provides planning support to advance the use of non-SOV modes, including assistance to areas that are underserved by RTAs and where there are gaps in the transit network	Technical assistance

FTA = Federal Transit Administration. MAPC = Metropolitan Area Planning Council. MassDOT = Massachusetts Department of Transportation. MPO = Metropolitan Planning Organization. TMA = Transportation management association. RTA = Regional transit authority. SOV = Single-occupancy vehicle.

Sources: Boston Region MPO, MassDOT, and MAPC.








The Coordinated Plan was developed with input received from transit providers, human service organizations, and other organizations that serve seniors and people with disabilities, municipalities, and members of the public. It documents the Boston region's current public transit and human services transportation; the unmet transportation needs of seniors and people with disabilities; strategies and actions to meet the unmet needs; and priorities for implementation. Overall, most comments from public input relate to improving transportation service, followed by improving transportation infrastructure. In addition, while there are many transportation options in the Boston region, as documented in Chapter 2, a lack of coordination between agencies continues to be a barrier with regards to improved access to desired destinations, especially between suburbs and across transit provider boundaries. Chapter 4 points to some potential strategies to address these needs and possible implementation priorities.

This 2019 update to the Coordinated Plan provides information about the transportation needs of seniors and people with disabilities, as well as strategies to address these needs and to support applications for Federal Transit Administration's Section 5310 program. It updates and replaces the Boston Region MPO's 2015 Coordinated Plan starting with the state fiscal year 2021 Community Transit Grant Program grant cycle. This document is expected to be updated again in four years in concert with the Metropolitan Planning Organization's next planned Long-Range Transportation Plan update, per federal recommendation.

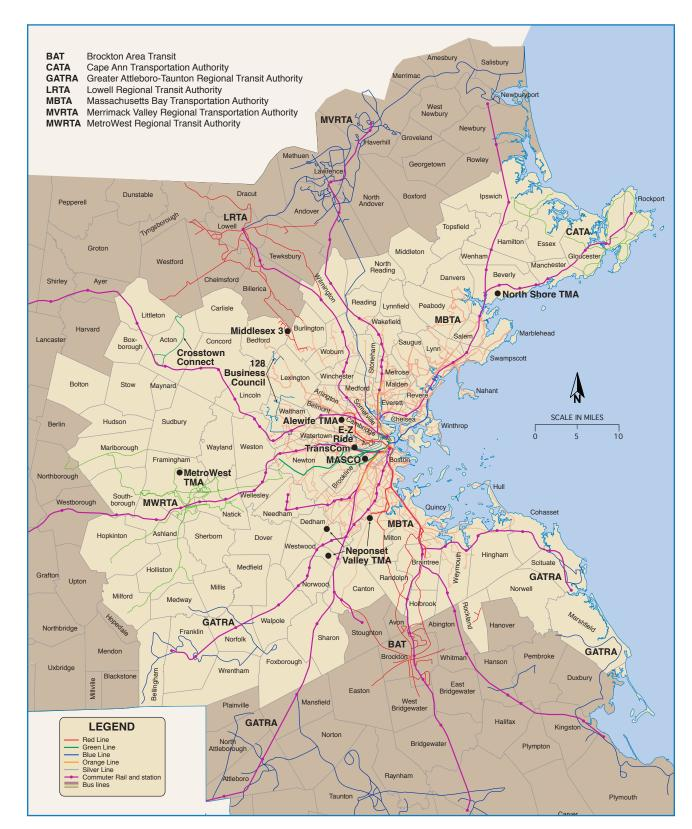







## APPENDIX A—MBTA, RTA, AND TMA TRANSIT SERVICES

Figure A-1
Fixed Route Service and Local Transit





# APPENDIX B—SURVEYS USED TO DEVELOP THE COORDINATED PLAN

# 2019 Coordinated Public Transit-Human Services Transportation Plan • B-2

## Figure B-1 Coordinated Plan Survey for Phase One

## **Transportation Survey** Thank you for taking this short survey. Your feedback will help us gather information about transportation needs, opportunities, and trends in your community. We appreciate your input. \* Required 1. Email address \* 2. Your name \* 3. Your residential zip code \* 4. Your affiliation (if any) 5. How well do you understand the following aspects of regional transportation planning? Mark only one oval per row. Not at all Not well Somewhat Well Very well Long-range planning Project funding Study selection Technical Assistance Opportunities Needs, opportunities, and study ideas The following questions offer an opportunity to provide input into the MPO's long-range planning and study selection. 6. What are the transportation needs in your community?

hat changes or trends do you see occur emographics, employment, housing, lan	ring that might affect the transportation system	
emographics, employment, housing, lan	ring that might affect the transportation system development, technology)?	
nat ideas do you have for future transpo	ortation studies or technical analyses?	
llowing questions relate to the needs of low	er-income people, people of color, people with	_
n ol	Nhat ideas do you have for future transpo	Nhat ideas do you have for future transportation studies or technical analyses?  Insportation needs of underserved populations  Is possible to the needs of lower-income people, people of color, people with limited English proficiency, young people, and older adults in your community.  What are the particular transportation needs of these populations in your community?

### (Figure B-1 cont.)

11	What opportunities do you see for addressing the transportation needs of these populations
	in your community?
	98 PULIO Y ENCONCIDA ENCONCIDADA (N. 19.0)
12	Which organizations serve these populations in your community?
	<del></del>
Pow	rered by
	Google Forms

# B-5 • 2019 Coordinated Public Transit-Human Services Transportation Plan

# Figure B-2 Coordinated Plan Survey for Phase Two

Surve	y
1. V	Which best describes your affiliation?
0	Regional Transit Agency (RTA)
0	Council on Aging (COA)
0	Disability commission or other municipal disability organization
0	Other municipal government (not a COA or disability commission)
0	State agency (such as the Massachusetts Department of Transportation)
0	Regional Coordinating Council (RCC)
0	Private transit provider, either for- or non-profit (such as a Transportation Management Association [TMA] or hospital)
0	Private citizen
0	Other (please specify)

### (Figure B-2 cont.)

ırvey	
e follov ner in n	ring questions are about transportation needs in your community and/or the communities you serve. You may answer with nind.
3. Ar	e there transportation needs that seniors have that are not being met? If so, please explain:
4. Ar	e there transportation needs that people with a disability have that are not being met? If so, please ain:
	four questions ask you to identify potential strategies for addressing the needs you described in the previous questions.  That infrastructure improvements would improve mobility for seniors and/or people with a disability?
	hat public transit service improvements or expansions to service would improve mobility for seniors
and/	or people with a disability?
	hat opportunities would you suggest to coordinate transit service to better serve the mobility needs
senio	ors and/or people with a disability?

### (Figure B-2 cont.)

Survey
Your answers to the next seven demographic questions will help us make sure that we reach people of all backgrounds.
9. How do you self-identify by race? (Check all that apply.)
Asian  Black or African American
American Indian or Alaskan Native
Native Hawaiian or other Pacific Islander
White Prefer not to answer
Other (please specify)
10. Are you Hispanic or Latino/a/x?
Yes
○ No
Prefer not to answer
11. What is your annual household income?
Less than \$45,000
\$45,000 to \$99,999
\$100,000 or more
Prefer not to answer
12. Do you have a disability?
Yes
○ No
Prefer not to answer

# B-9 • 2019 Coordinated Public Transit–Human Services Transportation Plan

### (Figure B-2 cont.)

13. What is your age?  Younger than 18 years  18 to 21 years  22 to 34 years  35 to 44 years  Older than 64 years  Prefer not to answer  14. What is your sex?  Male  Female  Prefer not to answer  Specify:  15. What is your home zip code?  ank you for completing the Boston Region MPO's survey.		
18 to 21 years 22 to 34 years 35 to 44 years 45 to 64 years Older than 64 years Prefer not to answer  14. What is your sex? Male Female Prefer not to answer Specify:  15. What is your home zip code?  ank you for completing the Boston Region MPO's survey.	13. \	What is your age?
22 to 34 years 35 to 44 years 45 to 64 years Older than 64 years Prefer not to answer  14. What is your sex? Male Female Prefer not to answer Specify:  15. What is your home zip code?  ank you for completing the Boston Region MPO's survey.	0	Younger than 18 years
35 to 44 years 45 to 64 years Older than 64 years Prefer not to answer  14. What is your sex? Male Female Prefer not to answer  Specify:  15. What is your home zip code?  ank you for completing the Boston Region MPO's survey.	$\bigcirc$	18 to 21 years
45 to 64 years Older than 64 years Prefer not to answer  14. What is your sex? Male Female Prefer not to answer Specify:  15. What is your home zip code?  ank you for completing the Boston Region MPO's survey.	$\circ$	22 to 34 years
Older than 64 years  Prefer not to answer  14. What is your sex?  Male  Female  Prefer not to answer  Specify:  15. What is your home zip code?  ank you for completing the Boston Region MPO's survey.	$\circ$	35 to 44 years
Prefer not to answer  14. What is your sex?  Male Female Prefer not to answer Specify:  15. What is your home zip code?  ank you for completing the Boston Region MPO's survey.	0	45 to 64 years
14. What is your sex?  Male  Female  Prefer not to answer  Specify:  15. What is your home zip code?  ank you for completing the Boston Region MPO's survey.	0	Older than 64 years
Male Female Prefer not to answer Specify:  L5. What is your home zip code?  ank you for completing the Boston Region MPO's survey.	$\bigcirc$	Prefer not to answer
Female  Prefer not to answer  Specify:  15. What is your home zip code?  ank you for completing the Boston Region MPO's survey.	14. \	What is your sex?
Prefer not to answer  Specify:  15. What is your home zip code?  ank you for completing the Boston Region MPO's survey.	0	Male
Specify:  15. What is your home zip code?  ank you for completing the Boston Region MPO's survey.	0	Female
15. What is your home zip code?  ank you for completing the Boston Region MPO's survey.	$\bigcirc$	Prefer not to answer
ank you for completing the Boston Region MPO's survey.	0	Specify:
ank you for completing the Boston Region MPO's survey.		
Roston Region MPO complies with all federal and Massachusetts civil rights laws and policies. Read the -full notice of your rights	15. \	What is your home zip code?
	ank	
	ank	you for completing the Boston Region MPO's survey.  on Region MPO complies with all federal and Massachusetts civil rights laws and policies. Read the full notice of your rights
	ank	you for completing the Boston Region MPO's survey.  on Region MPO complies with all federal and Massachusetts civil rights laws and policies. Read the full notice of your rights
	ank	you for completing the Boston Region MPO's survey.  on Region MPO complies with all federal and Massachusetts civil rights laws and policies. Read the full notice of your rights
	ank	you for completing the Boston Region MPO's survey.  on Region MPO complies with all federal and Massachusetts civil rights laws and policies. Read the full notice of your rights
	ank	you for completing the Boston Region MPO's survey.  on Region MPO complies with all federal and Massachusetts civil rights laws and policies. Read the full notice of your rights
	ank	you for completing the Boston Region MPO's survey.  on Region MPO complies with all federal and Massachusetts civil rights laws and policies. Read the full notice of your rights
	ank	you for completing the Boston Region MPO's survey.  on Region MPO complies with all federal and Massachusetts civil rights laws and policies. Read the full notice of your rights
	ank	you for completing the Boston Region MPO's survey.  on Region MPO complies with all federal and Massachusetts civil rights laws and policies. Read the full notice of your rights
	ank	you for completing the Boston Region MPO's survey.  on Region MPO complies with all federal and Massachusetts civil rights laws and policies. Read the full notice of your rights
	ank	you for completing the Boston Region MPO's survey.  on Region MPO complies with all federal and Massachusetts civil rights laws and policies. Read the full notice of your rights
	ank	you for completing the Boston Region MPO's survey.  on Region MPO complies with all federal and Massachusetts civil rights laws and policies. Read the full notice of your rights



