




Agenda

- **01** Project Overview
- **02** Project Design Updates
- **04** Project Status and Next Steps
- 05 Question & Answer





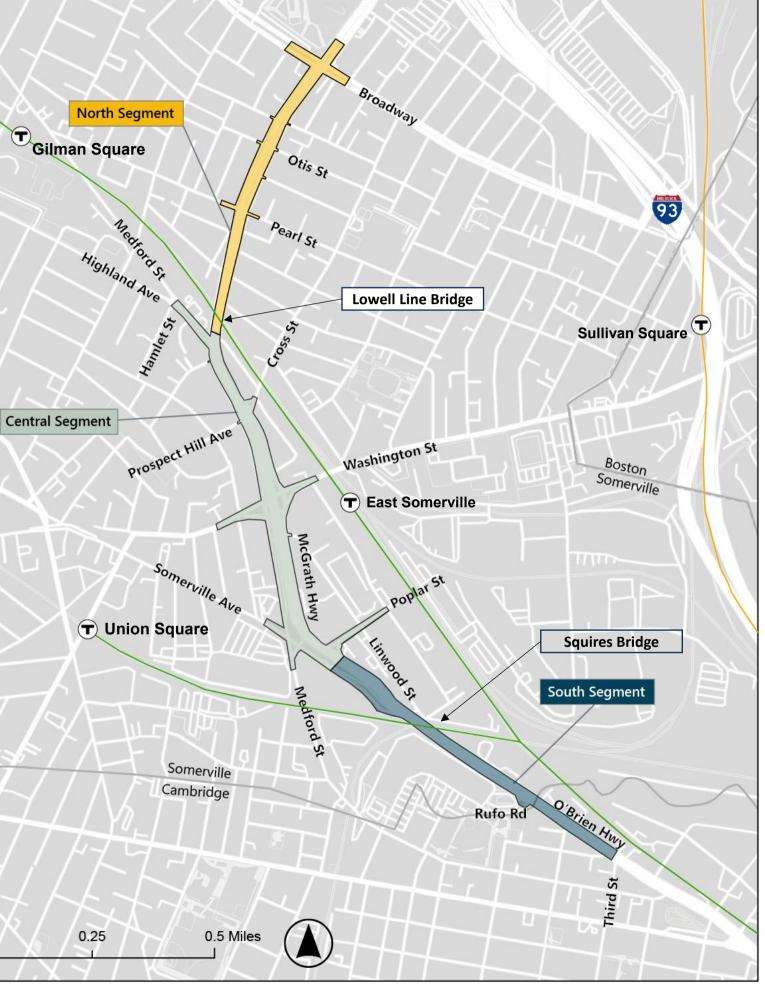




Project Area

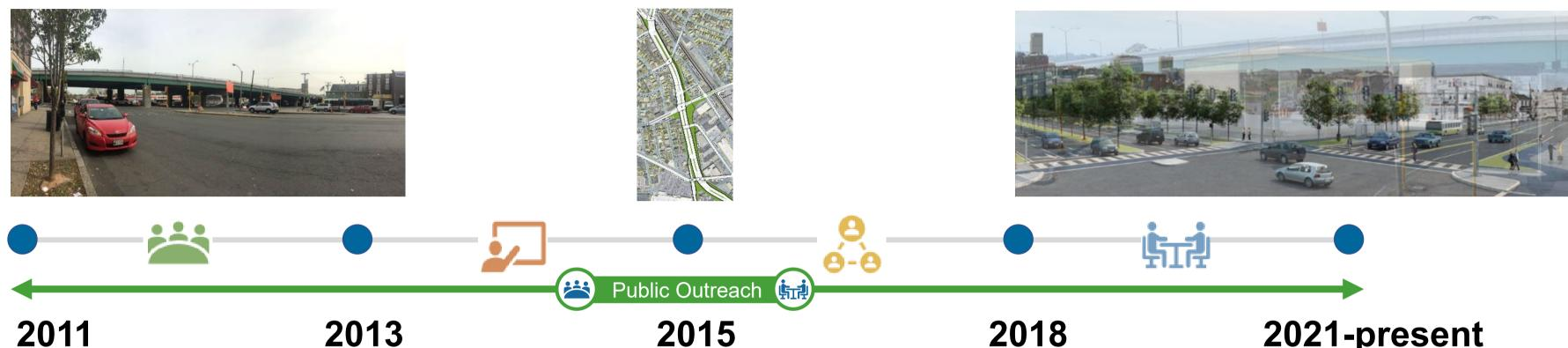
- This McGrath Boulevard project extends along McGrath Highway from the southern extent Third Street in Cambridge to Broadway in Somerville.
- Project design split into 3 segments
 - North: Broadway to MBTA Lowell Line Bridge
 - Central: MBTA Lowell Line Bridge to Squire's Bridge
 - **South:** Squire's Bridge to Third Street (Cambridge)
- This McGrath Boulevard project is adjacent to the following Somerville neighborhoods:
 - East Somerville
 - Union Square
 - Brickbottom
 - Winter Hill
 - Prospect Hill







Project Timeline



McCarthy Overpass identified as needing replacement

"Grounding McGrath" study recommended its removal & replacement with street-level multimodal boulevard

MassDOT convened **McGrath Boulevard** Project Development Working Group

2021-present

McGrath Boulevard included in regional transportation plan

Submission of 25% design: conducted survey, environmental studies, utility investigation

McGrath Boulevard Project programmed for federal and state funding starting in 2027 TIP year



Public Outreach Overview

- 8 working group meetings
- **2** public information meetings:
- **10** targeted briefings:
 - Cities of Somerville and Cambridge
 - Abutters
 - Somerville Community Groups
 - Portuguese Sportsman's Club



- Livable Streets Alliance
- MassDOT District offices

Appearances by project team members

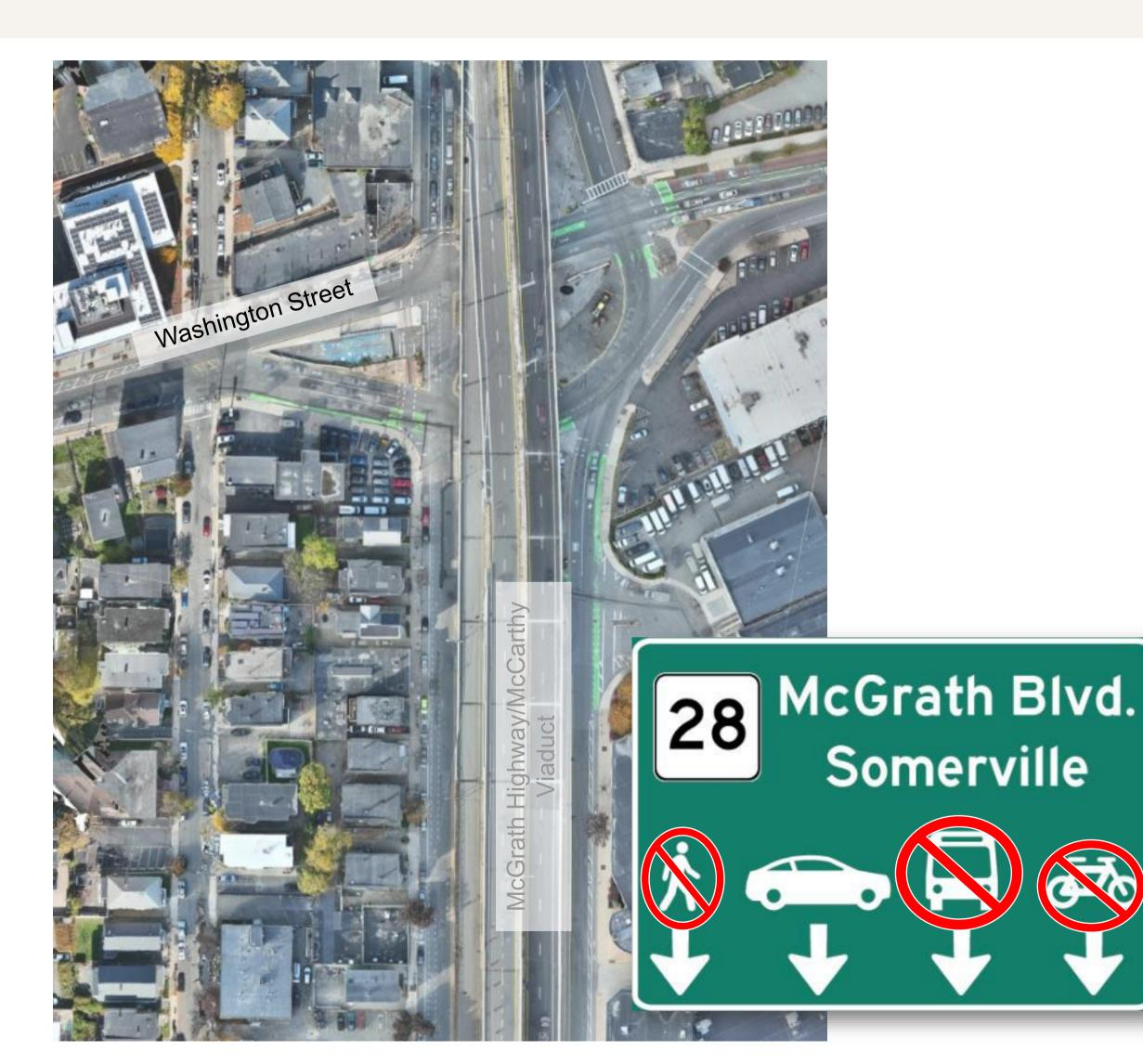
- Tufts University
- Somerville ArtBeat festival

Public Outreach Success

- Consensus for preferred alternative among stakeholders and public
- Successfully programmed construction funding (FY 2027)



MASSACHUSETTS DEPARTMENT OF TRANSPORTATION



Reasons for the Project

- McCarthy Viaduct overpass is structurally deficient
- McGrath Highway is overbuilt for the number of vehicles that need to use it
- Accessibility standards not met along the corridor



Project Goals



- Safety improvements to support Vision Zero objectives
- Improve neighborhood connections to nearby amenities
- Improve facilities supporting sustainable transportation
- **Resilient infrastructure** to face our changing climate
- Accessible design that removes barriers





Project Design Updates

Proposed Design – McGrath Boulevard

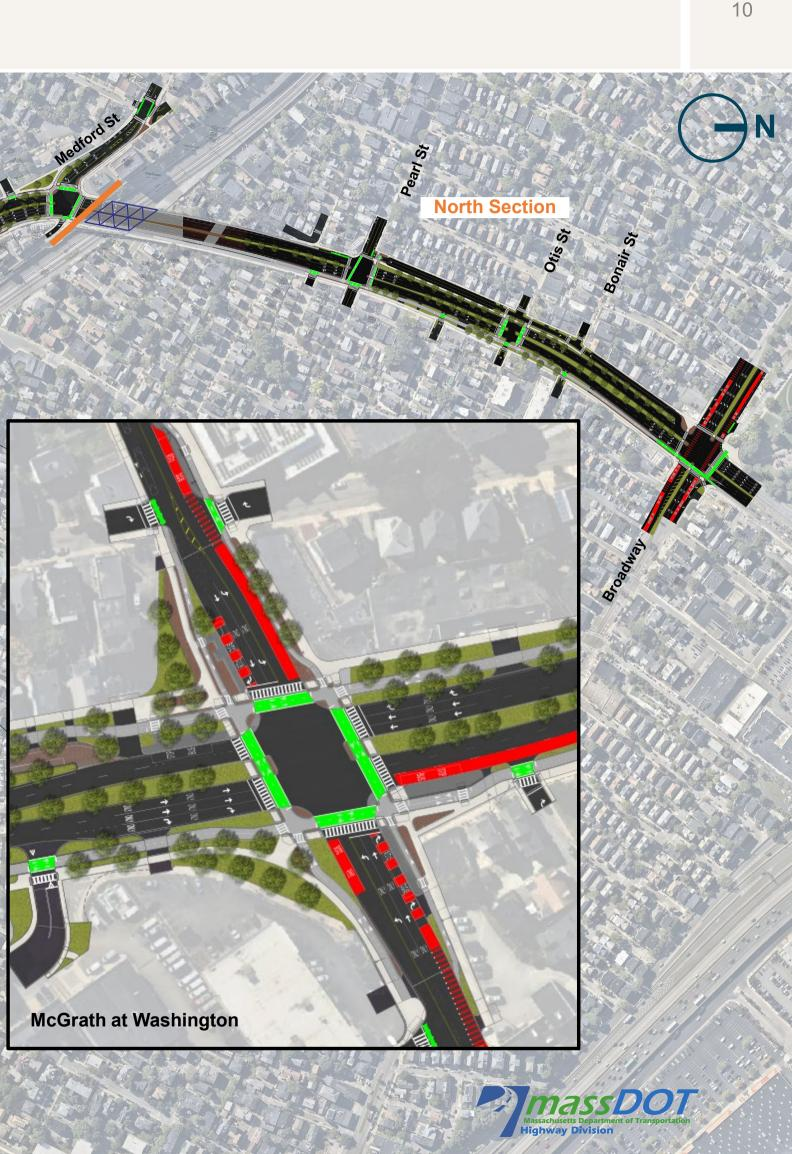
South Section

Rufo Ro

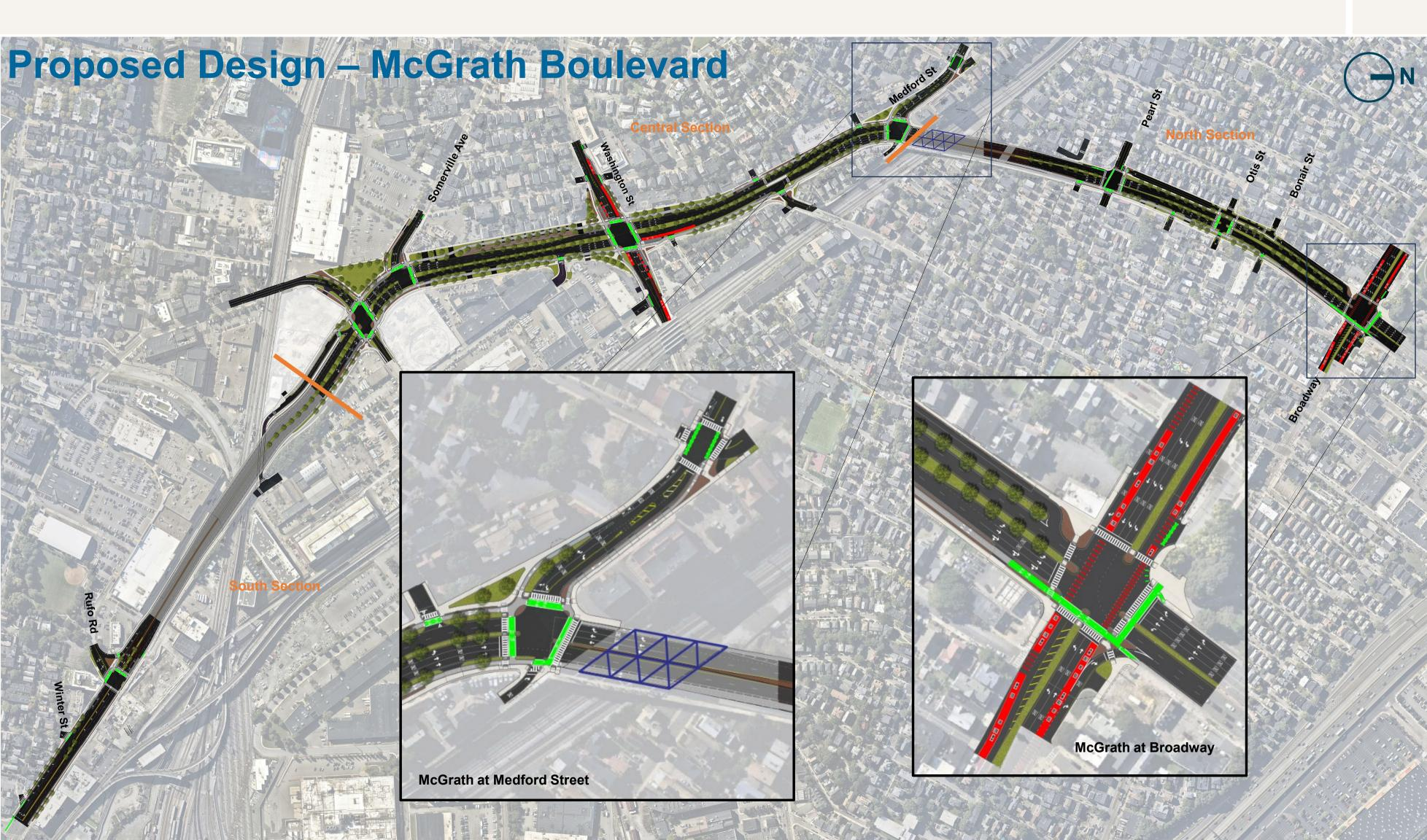
Meditore

McGrath at Somerville Ave

Central Section



MASSACHUSETTS DEPARTMENT OF TRANSPORTATION



Roadway Reallocation



Representative location south of the pedestrian overpass bridge near Otis Street

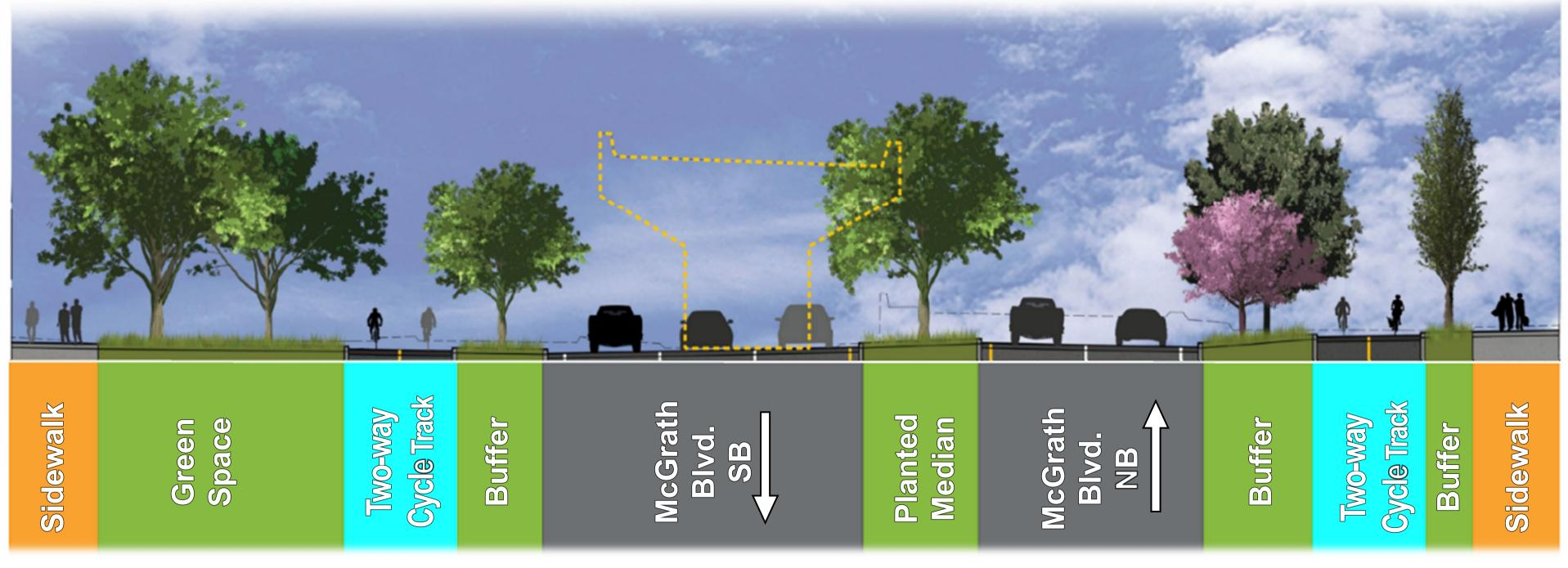


MASSACHUSETTS DEPARTMENT OF TRANSPORTATION

McGrath Boulevard Cross Section north of Somerville Avenue




Existing McGrath Highway





Section Location





Existing condition, as seen looking south from Washington Street






Conceptual design, as seen looking south from Washington Street



Somerville Avenue – Existing Condition



Existing condition, as seen looking north at the Somerville Avenue intersection



View Location



Somerville Avenue – Concept Rendering



Conceptual design, as seen looking north at the Somerville Avenue intersection



View Location





Project Status

Project Status

Project Cost

• Total project cost estimate (as of 25% design): **\$123,448,000**

North Segment	Central Segment	Southern Segment
\$18.6 million	\$92.6 million	\$12.3 million

USDOT Grant

- Applied for Reconnecting Communities Discretionary Grant Program for central section of McGrath for **\$43.15 million**
 - Anticipating results of grant application in early 2025

Design Status

- 25% design, state ROW plans and environmental review checklist submitted **October 18, 2024**
- 25% design under review
- Schedule shows Ad Date: 7/3/2027

McGrath Boulevard: Viaduct Removal and Road Reconstruction in Somerville, MA

Reconnecting Communities Pilot (RCP) Discretionary Grant Program FY 2024



September 30, 2024 Submitted to: Office of the Secretary of Transportation, USDOT Submitted by: Massachusetts Department of Transportation





Our next steps



Continue Outreach

- Stakeholders
- EJ neighborhoods
- Somerville
- Cambridge
- Public Information
 Meeting



Design Public Hearing

Present full 25% level design



75% Design

- Project coordination
- Plan development
- Environmental Review
- 75% ROW

•

•



Summer 2025

2025-2026



Final Design

Complete Environmental Review

100% Design

Complete ROW

• Prepare Bid Package

2026 - 2027



Construction

- Advertisement
- Bid Review
- Select Contractor
- Notice to Proceed

Begins 2027





